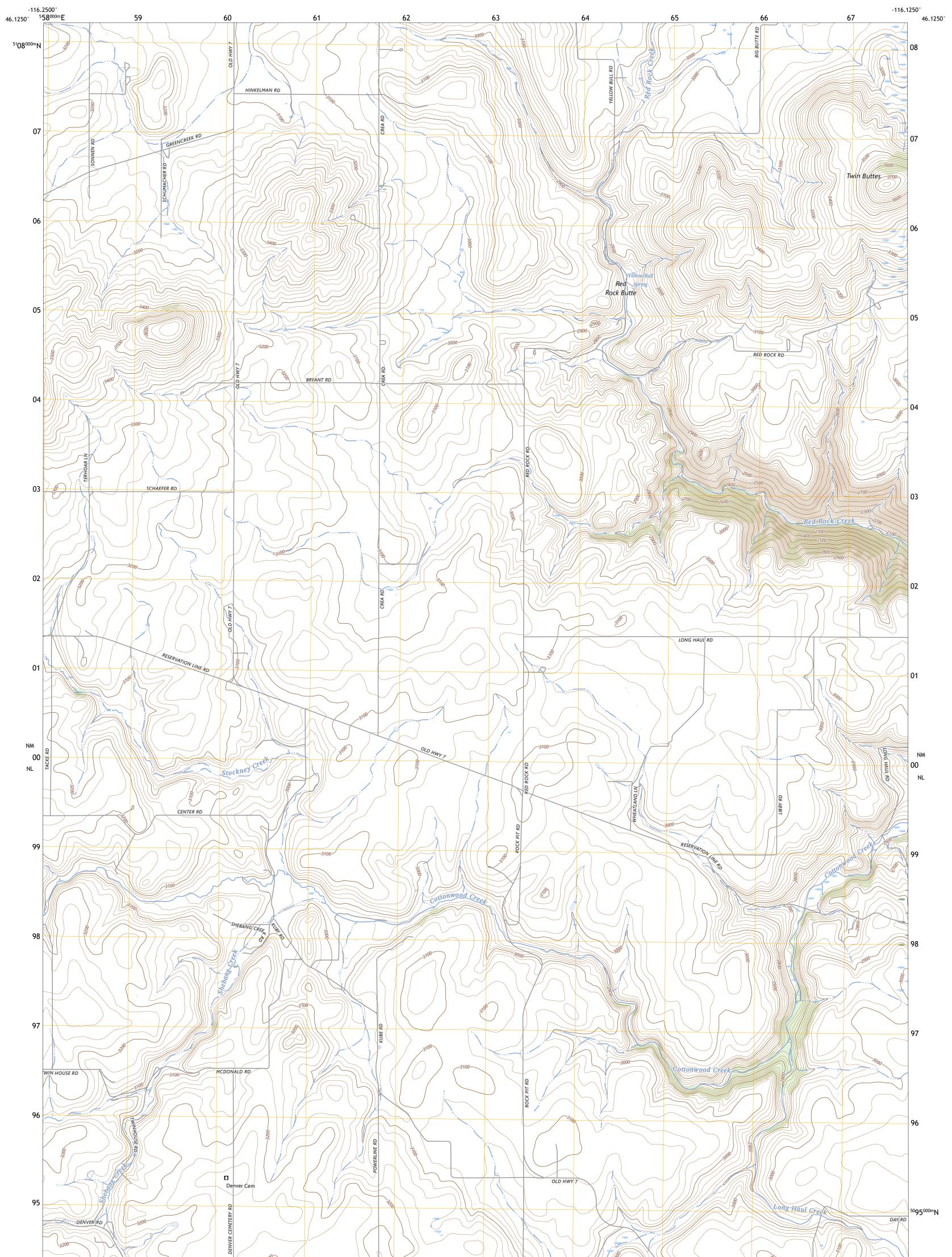
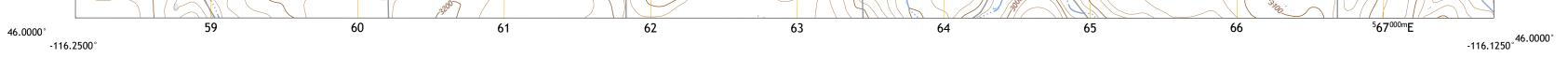


U.S. GEOLOGICAL SURVEY

The National Map US Topo

NEZPERCE SW QUADRANGLE IDAHO - IDAHO COUNTY 7.5-MINUTE SERIES





Produced by the United States Geological Survey North American Datum of 1983 (NAD83) World Geodetic System of 1984 (WGS84). Projection and 1 000-meter grid:Universal Transverse Mercator, Zone 11T This map is not a legal document. Boundaries may be generalized for this map scale. Private lands within government reservations may not be shown. Obtain permission before entering private lands.

 Imagery......NAIP, July 2019 - August 2019

 Roads......NAIP, July 2019 - August 2019

 Roads......Naironal Bureau, 2016

 Names......GNIS, 1979 - 2021

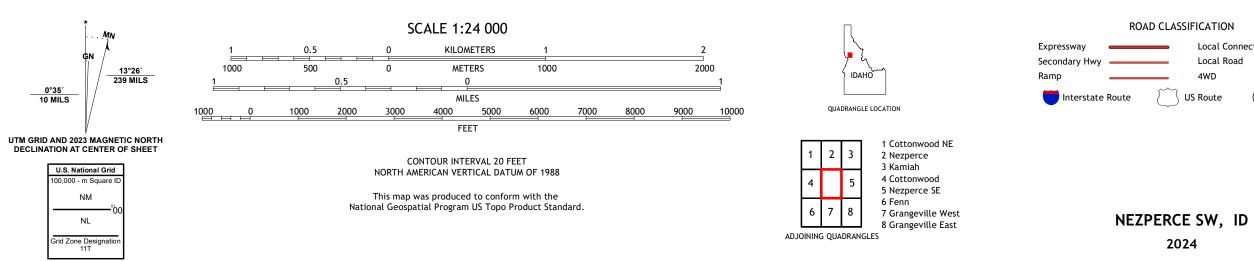
 Hydrography......Rational Hydrography Dataset, 2002 - 2019

 Contours.....National Elevation Dataset, 1999

 Boundaries......Multiple sources; see metadata file 2021 - 2022

 Public Land Survey System.......BLM, 2019

 Wetlands......FWS National Wetlands Inventory 1981 - 1981





Local Connector _____

State Route

Local Road

4WD