
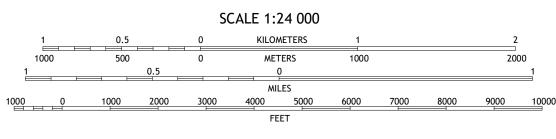


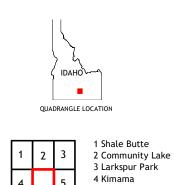
-113.7500°



Grid Zone Designati 12T



CONTOUR INTERVAL 10 FEET NORTH AMERICAN VERTICAL DATUM OF 1988 This map was produced to conform with the National Geospatial Program US Topo Product Standard, 2011. A metadata file associated with this product is draft version 0.6.18



ADJOINING QUADRANGLES

5 Max

6 Burley NE 7 Rupert NW

8 Acequia



