
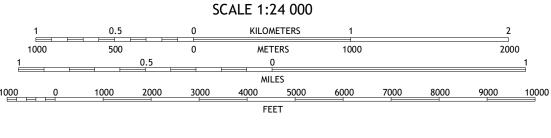


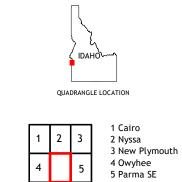
Produced by the United States Geological Survey North American Datum of 1983 (NAD83) World Geodetic System of 1984 (WGS84). Projection and 1 000-meter grid:Universal Transverse Mercator, Zone 11T This map is not a legal document. Boundaries may be generalized for this map scale. Private lands within government reservations may not be shown. Obtain permission before entering private lands. Imagery..... Roads...... Names.....NAIP, July 2016 - January 2018 U.S. Census Bureau, 2016GNIS, 1979 - 2019 Hydrography.......National Hydrography Dataset, 2002 - 2019
Contours.......National Elevation Dataset, 2000
Boundaries......Multiple sources; see metadata file 2017 - 2018
Public Land Survey System........BLM, 2019
Wetlands.....FWS National Wetlands Inventory 1981 - 1983



NJ

Grid Zone Designation





ADJOINING QUADRANGLES

6 Adrian

7 Wilder

8 Notus



2020