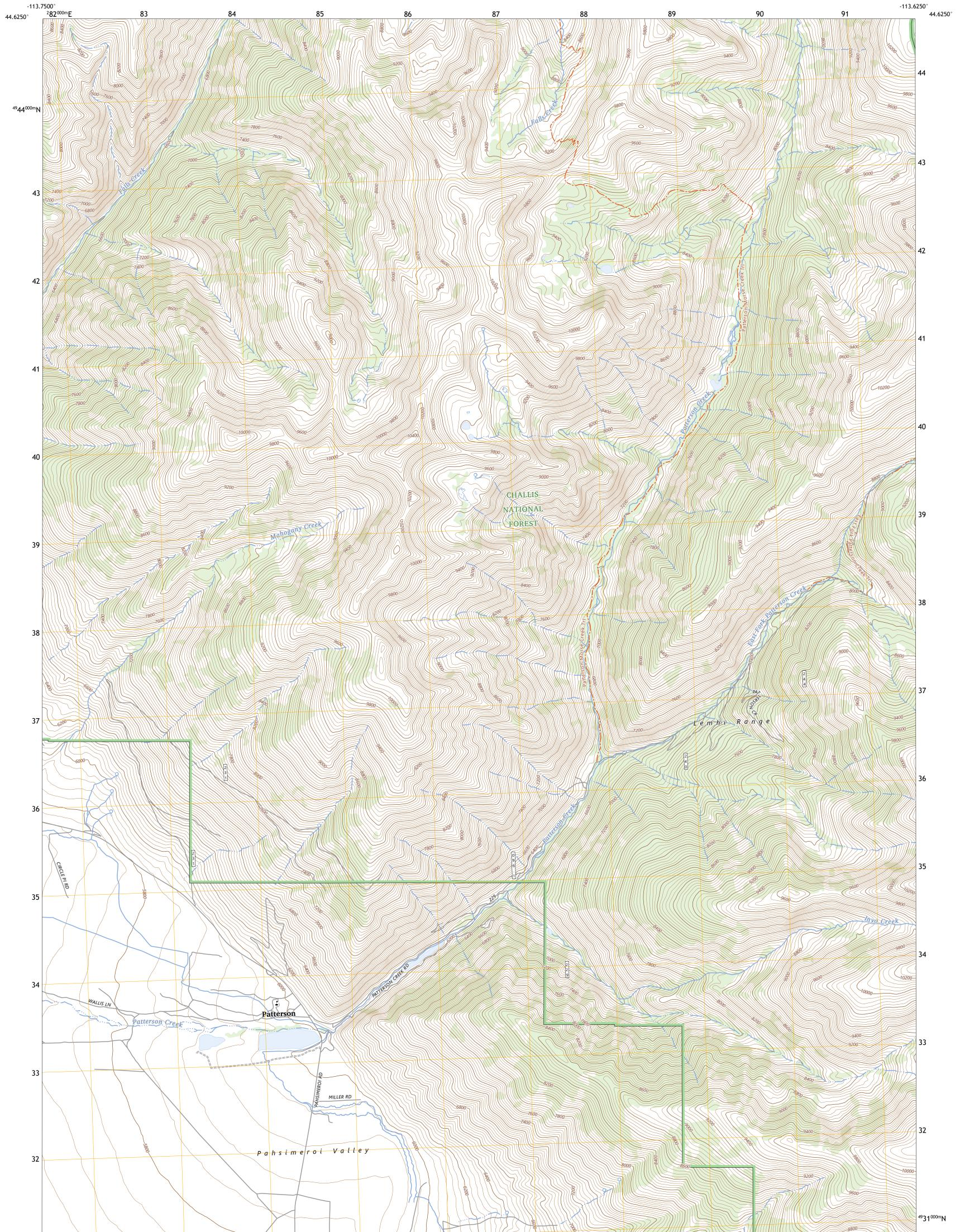


The National Map US Topo

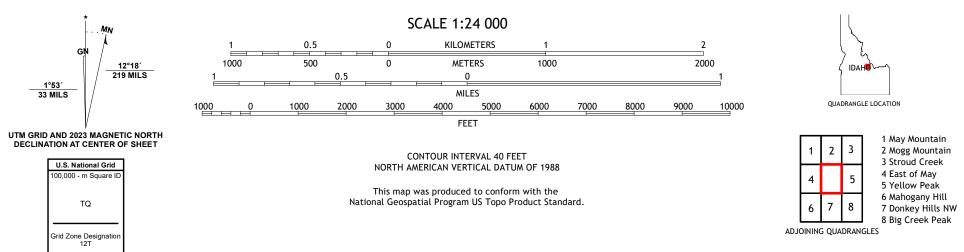
USEST SEPARCE USEST SEPARCE

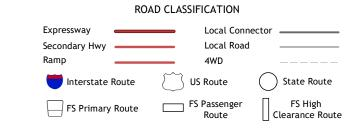
PATTERSON QUADRANGLE IDAHO - LEMHI COUNTY 7.5-MINUTE SERIES





Produced by the United States Geological Survey North American Datum of 1983 (NAD83) World Geodetic System of 1984 (WGS84). Projection and 1 000-meter grid:Universal Transverse Mercator, Zone 12T This map is not a legal document. Boundaries may be generalized for this map scale. Private lands within government reservations may not be shown. Obtain permission before entering private lands.





Check with local Forest Service unit for current travel conditions and restrictions.

PATTERSON, ID

2024

1 May Mountain

2 Mogg Mountain 3 Stroud Creek

4 East of May

5 Yellow Peak