
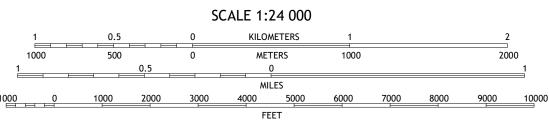


National

Wetlands



Grid Zone Designati 11T

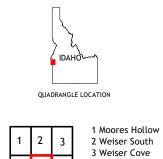


CONTOUR INTERVAL 10 FEET

NORTH AMERICAN VERTICAL DATUM OF 1988

This map was produced to conform with the National Geospatial Program US Topo Product Standard, 2011.

A metadata file associated with this product is draft version 0.6.18



ADJOINING QUADRANGLES

4 Malheur Butte

5 Birding Island

8 New Plymouth

6 Cairo 7 Nyssa

