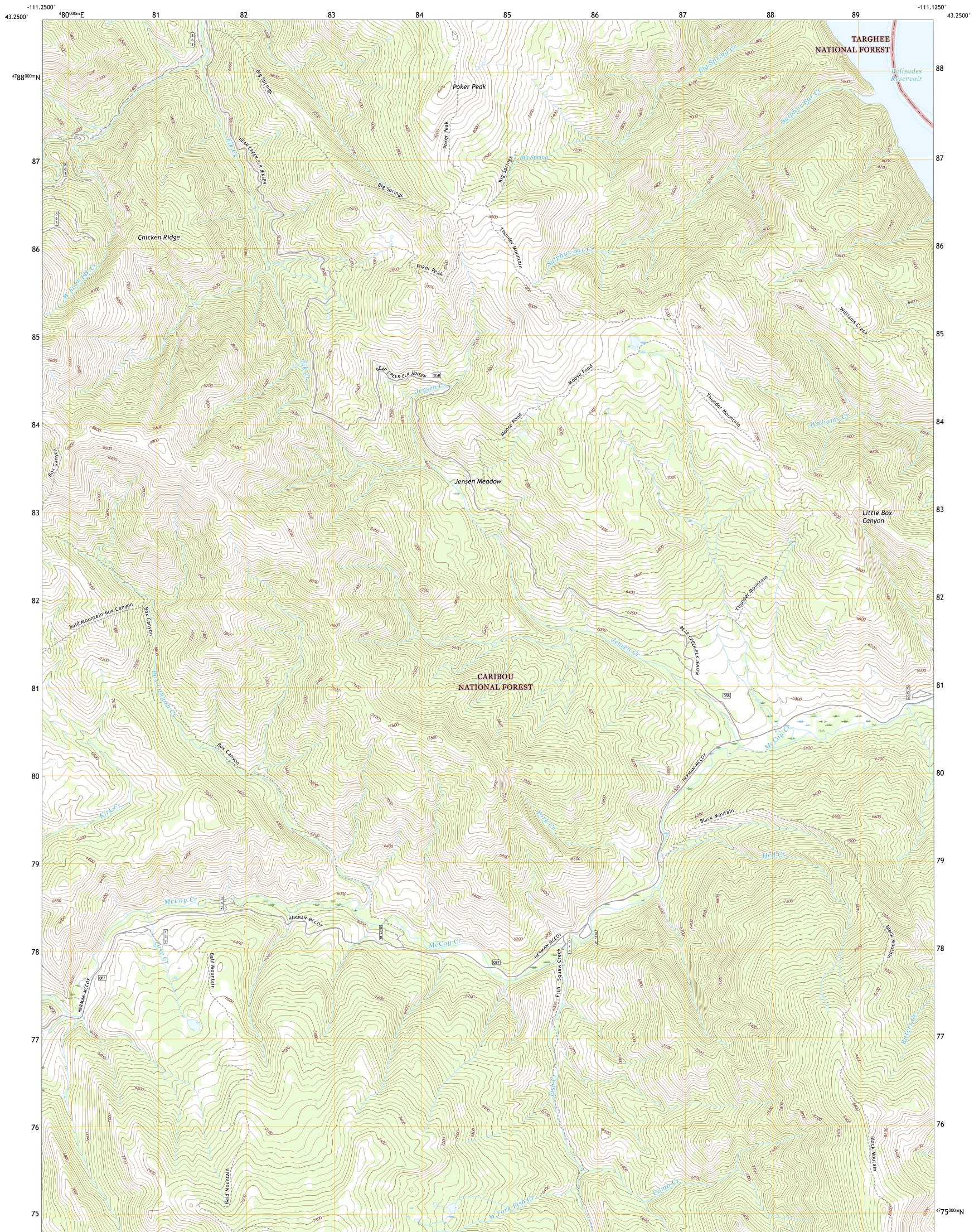


The National Map US Topo

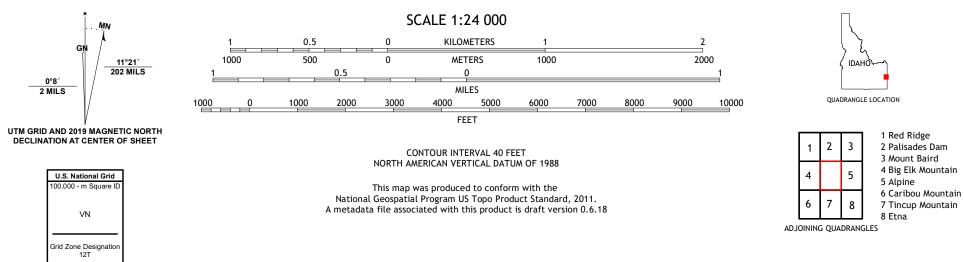
ULST SPACE

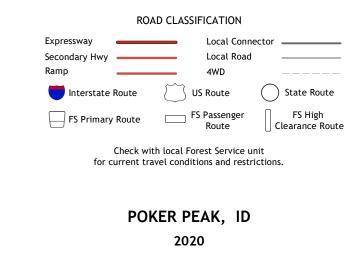
POKER PEAK QUADRANGLE IDAHO - BONNEVILLE COUNTY 7.5-MINUTE SERIES





Produced by the United States Geological Survey North American Datum of 1983 (NAD83) World Geodetic System of 1984 (WGS84). Projection and 1 000-meter grid:Universal Transverse Mercator, Zone 12T This map is not a legal document. Boundaries may be generalized for this map scale. Private lands within government reservations may not be shown. Obtain permission before entering private lands.





3 Mount Baird 4 Big Elk Mountain

