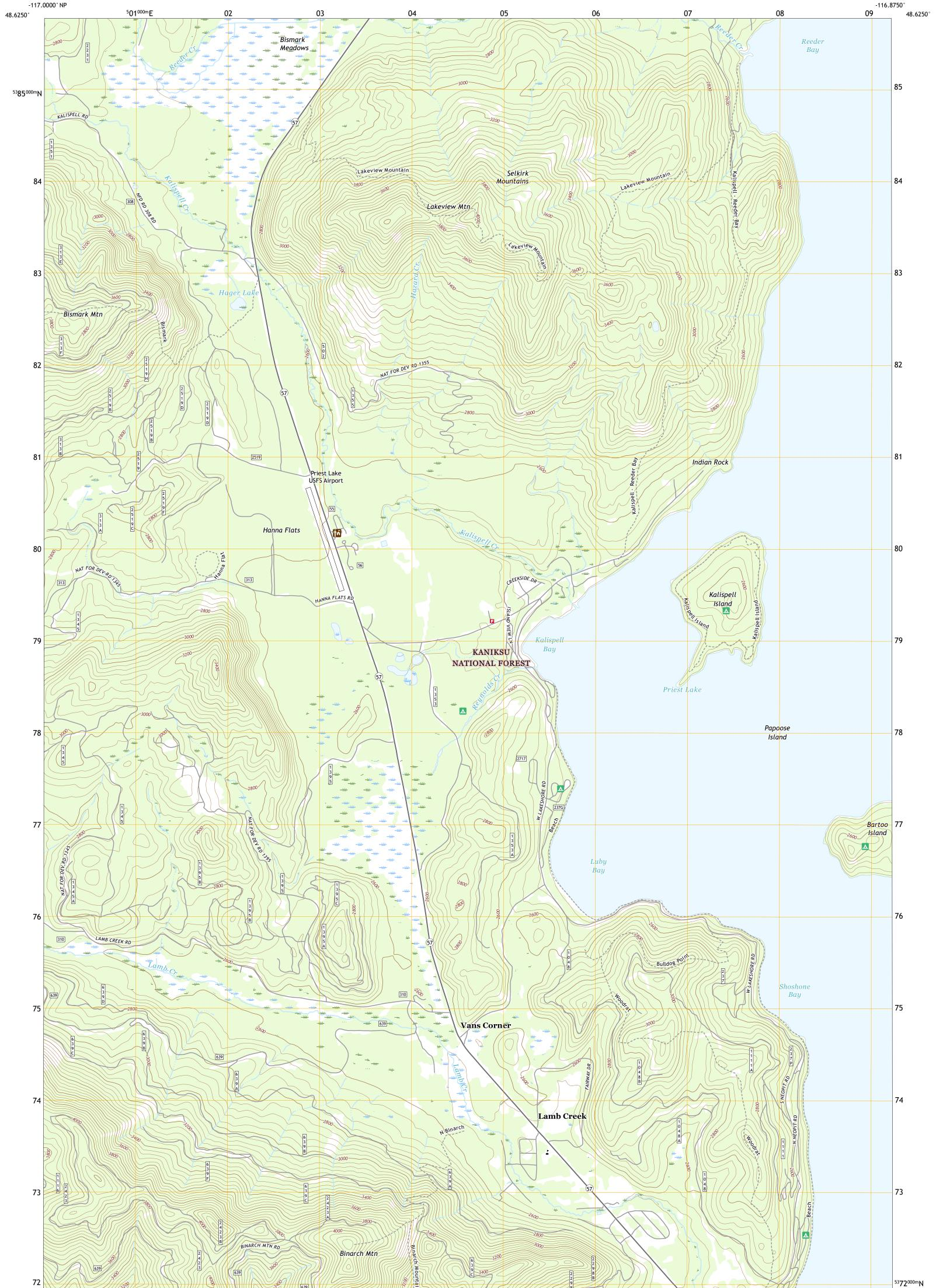





PRIEST LAKE SW QUADRANGLE IDAHO - BONNER COUNTY 7.5-MINUTE SERIES

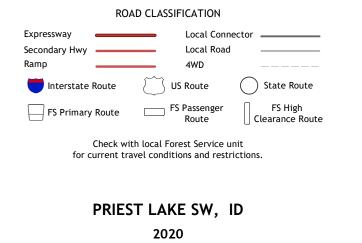




Produced by the United States Geological Survey North American Datum of 1983 (NAD83) World Geodetic System of 1984 (WGS84). Projection and 1 000-meter grid:Universal Transverse Mercator, Zone 11U This map is not a legal document. Boundaries may be generalized for this map scale. Private lands within government reservations may not be shown. Obtain permission before entering private lands.

.....NAIP, October 2017 - January 2018 Imagery.... Roads.....





3 Priest Lake NE 4 Gleason Mountain

6 Galena Point

NSN. 7643016364509