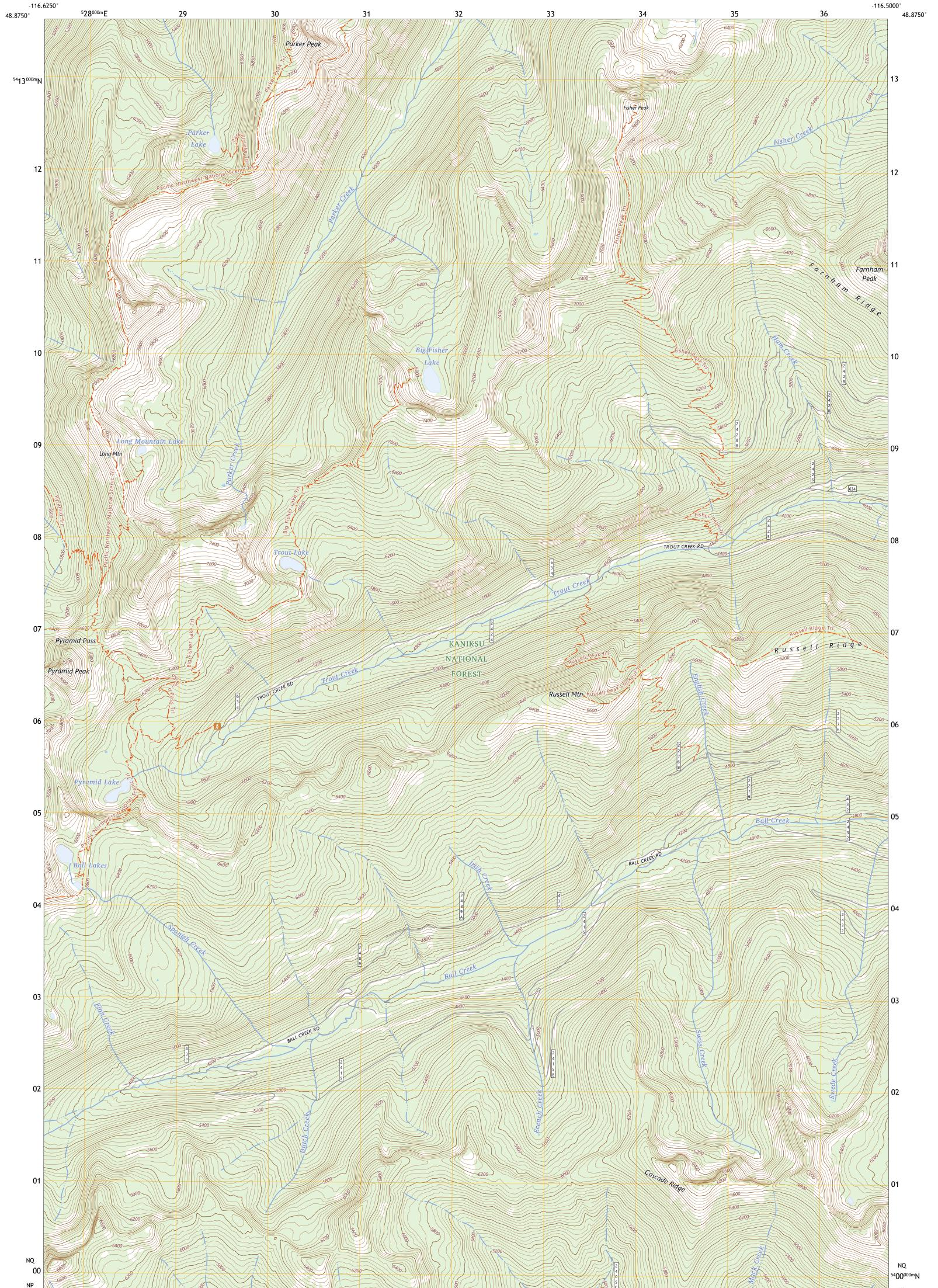
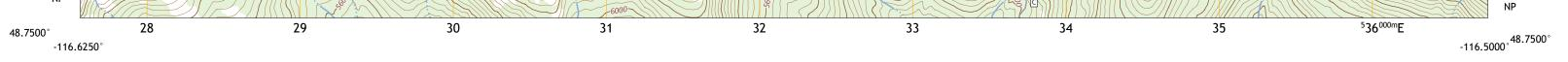


The National Map US Topo

USS STREET

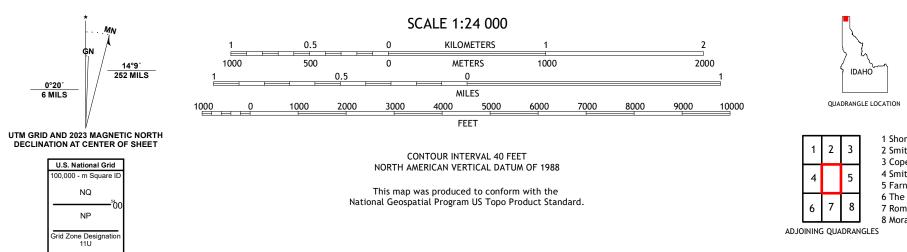
PYRAMID PEAK QUADRANGLE IDAHO - BOUNDARY COUNTY 7.5-MINUTE SERIES





Produced by the United States Geological Survey North American Datum of 1983 (NAD83) World Geodetic System of 1984 (WGS84). Projection and 1 000-meter grid:Universal Transverse Mercator, Zone 11U This map is not a legal document. Boundaries may be generalized for this map scale. Private lands within government reservations may not be shown. Obtain permission before entering private lands.

Imagery......NAIP, August 2019 - August 2019 Roads.....U.S. Census Bureau, Not Available Roads within US Forest Service Lands......FSTopo Data with limited Forest Service updates, 2013 Names......GNIS, 1979 - 2021 Hydrography.....National Hydrography Dataset, 2002 - 2023 Contours.....Multiple sources; see metadata file 2017 - 2022 Public Land Survey System......BLM, 2019 Wetlands.....FWS National Wetlands Inventory 1981







Check with local Forest Service unit for current travel conditions and restrictions.



1 Shorty Peak 2 Smith Falls 3 Copeland

4 Smith Peak

8 Moravia

5 Farnham Peak 6 The Wigwams 7 Roman Nose

2024