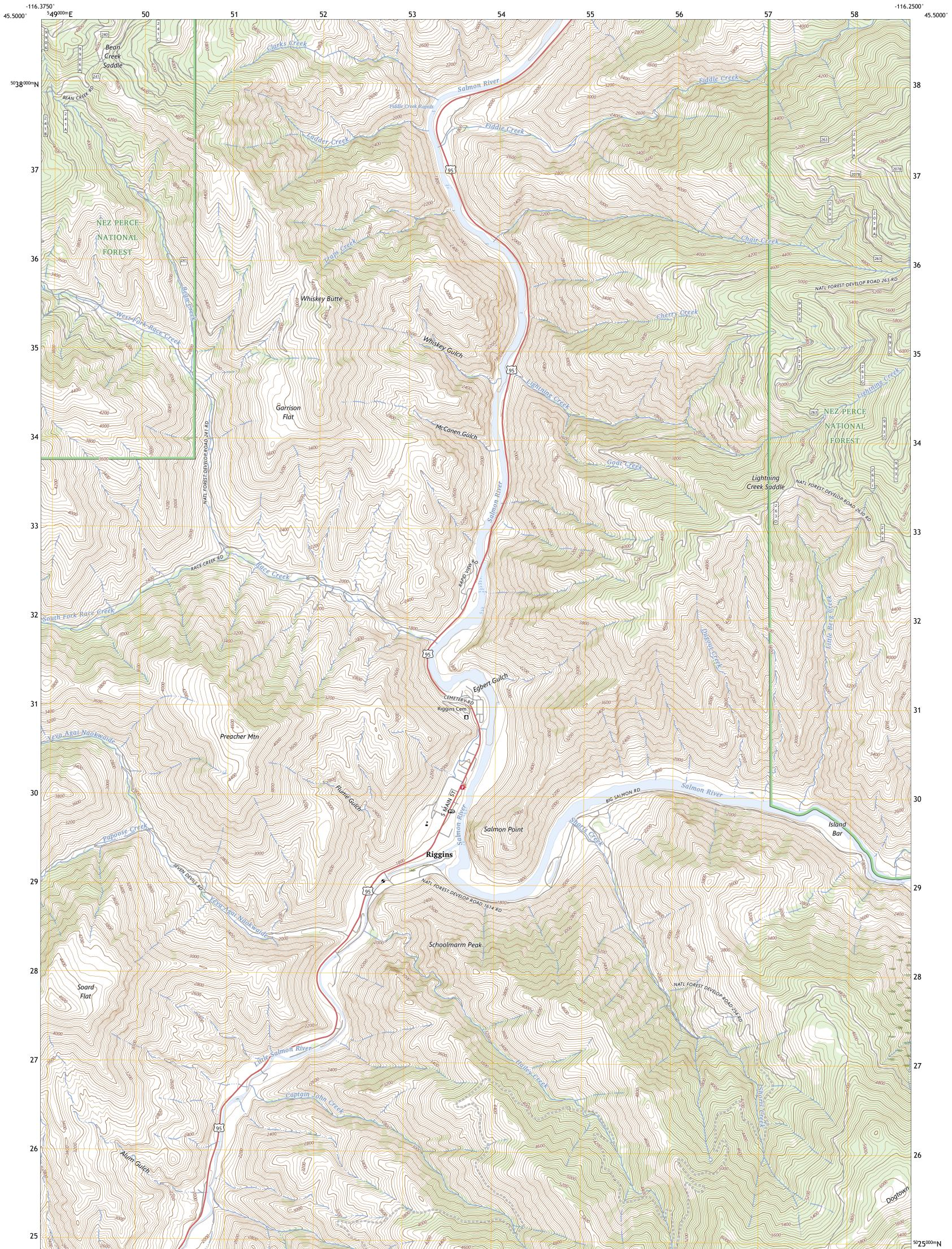


The National Map US Topo

ULST SPACE

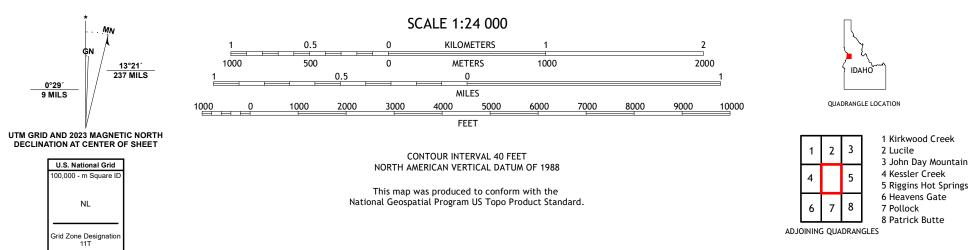
RIGGINS QUADRANGLE IDAHO - IDAHO COUNTY 7.5-MINUTE SERIES

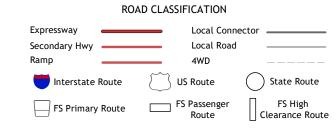




Produced by the United States Geological Survey North American Datum of 1983 (NAD83) World Geodetic System of 1984 (WGS84). Projection and 1 000-meter grid:Universal Transverse Mercator, Zone 11T This map is not a legal document. Boundaries may be generalized for this map scale. Private lands within government reservations may not be shown. Obtain permission before entering private lands.

Imagery......NAIP, July 2019 - August 2019 Roads.....U.S. Census Bureau, 2016 - 2016 Roads within US Forest Service Lands.......FSTopo Data with limited Forest Service updates, 2013 Names......GNIS, 1979 - 2023 Hydrography.....National Hydrography Dataset, 2002 - 2021 Contours.....Multiple sources; see metadata file 2017 - 2022 Public Land Survey System......BLM, 2019 Wetlands......BLM, 2009





Check with local Forest Service unit for current travel conditions and restrictions.



2024