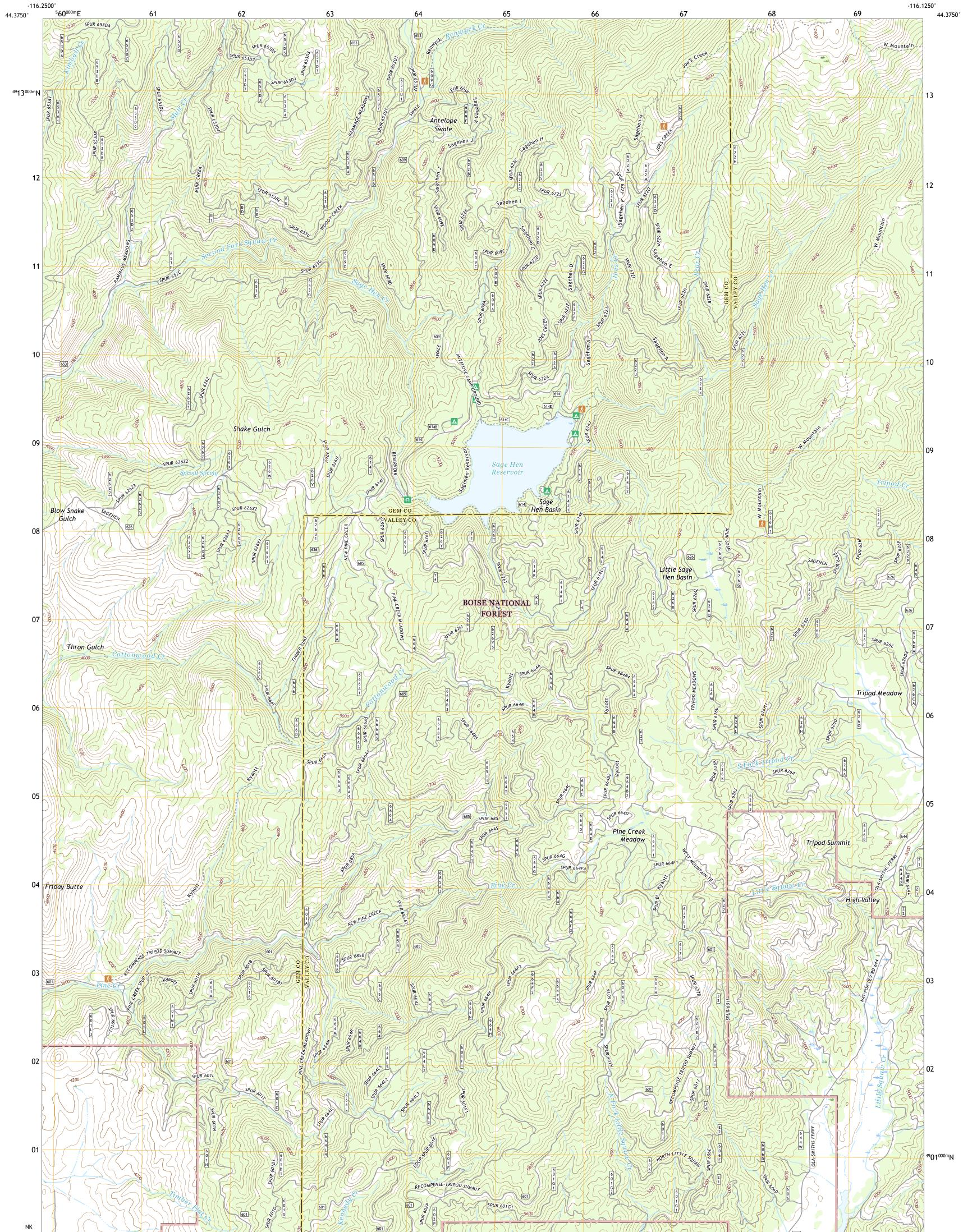
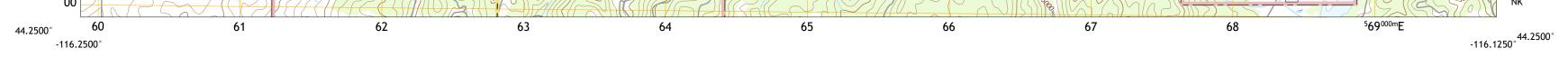



SAGE HEN RESERVOIR QUADRANGLE IDAHO 7.5-MINUTE SERIES

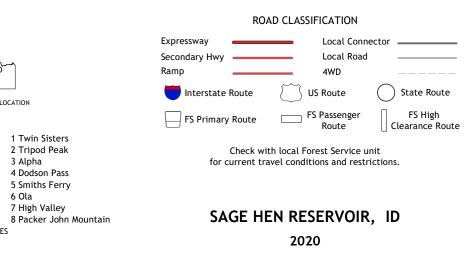




Produced by the United States Geological Survey North American Datum of 1983 (NAD83) World Geodetic System of 1984 (WGS84). Projection and 1 000-meter grid:Universal Transverse Mercator, Zone 11T This map is not a legal document. Boundaries may be generalized for this map scale. Private lands within government reservations may not be shown. Obtain permission before entering private lands.

Imagery				NAIP, Sep	tember 201	7 - Janı	Jary 2	2018	
Roads			U.S	5. Cens	us Bu	reau,	2	2016	UTM
Roads wit	thin US	Forest S	ervice L	.ands		.FSTopo	b	Data	DE
		v	vith limited	l Forest Ser	vice updat	es, 201	3 - 2	2017	
Names					GNI	S, 1979	9-2	2020	
Hydrography			.National	Hydrography	Dataset,	2001	- 3	2019	
Contours			Nati	onal Elev	/ation É	ataset,		2019	
Boundaries	Mu	ltiple sou	rces; see	metadata	a file 1	2017	- :	2018	
Public La	nd Survey	System.				BLM	, :	2019	
Wetlands	Fv	VS Natior	nal Wetla	ands Inve	ntory 19	981 -		2009	





6 Ola