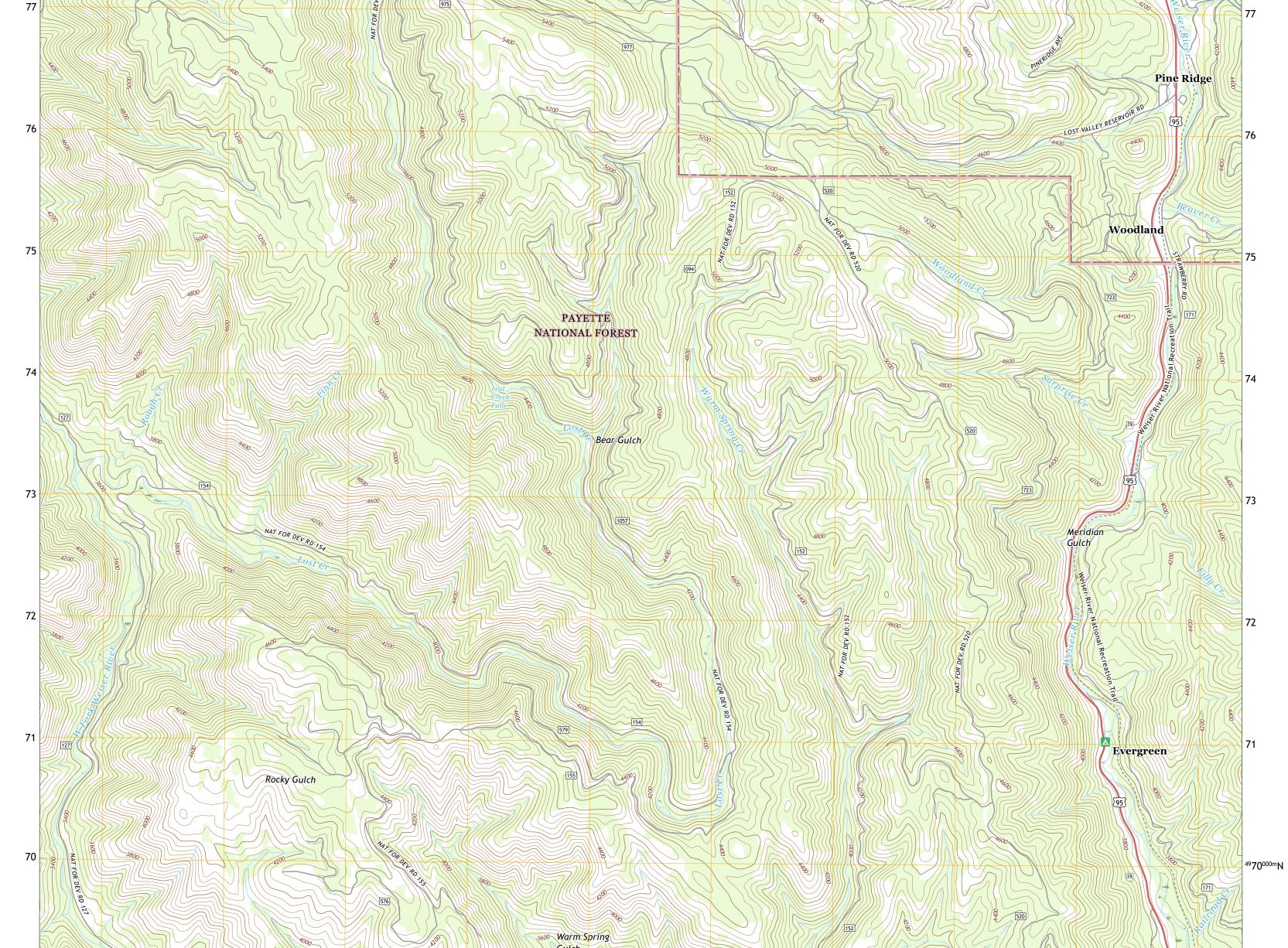



U.S. DEPARTMENT OF THE INTERIOR U.S. GEOLOGICAL SURVEY

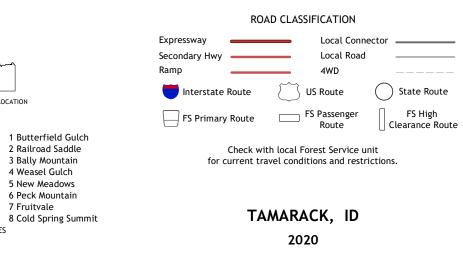




**Produced by the United States Geological Survey** North American Datum of 1983 (NAD83) World Geodetic System of 1984 (WGS84). Projection and 1 000-meter grid:Universal Transverse Mercator, Zone 11T This map is not a legal document. Boundaries may be generalized for this map scale. Private lands within government reservations may not be shown. Obtain permission before entering private lands.

magery	NAIP, June 2017 - Januar	y 2018
Roads	U.S. Census Bureau,	2016
Roads within US Forest Service	LandsFSTopo	Data
with lin	nited Forest Service updates, 2013	- 2017
Names	GNIS, 1979	- 2020
HydrographyNatio	onal Hydrography Dataset, 1899	- 2019
Contours	National Elevation Dataset, 2000	- 2018
BoundariesMultiple sources;	see metadata file 2017 -	2018
Public Land Survey System	BLM,	2019
WetlandsFWS National	Wetlands Inventory	1981





##