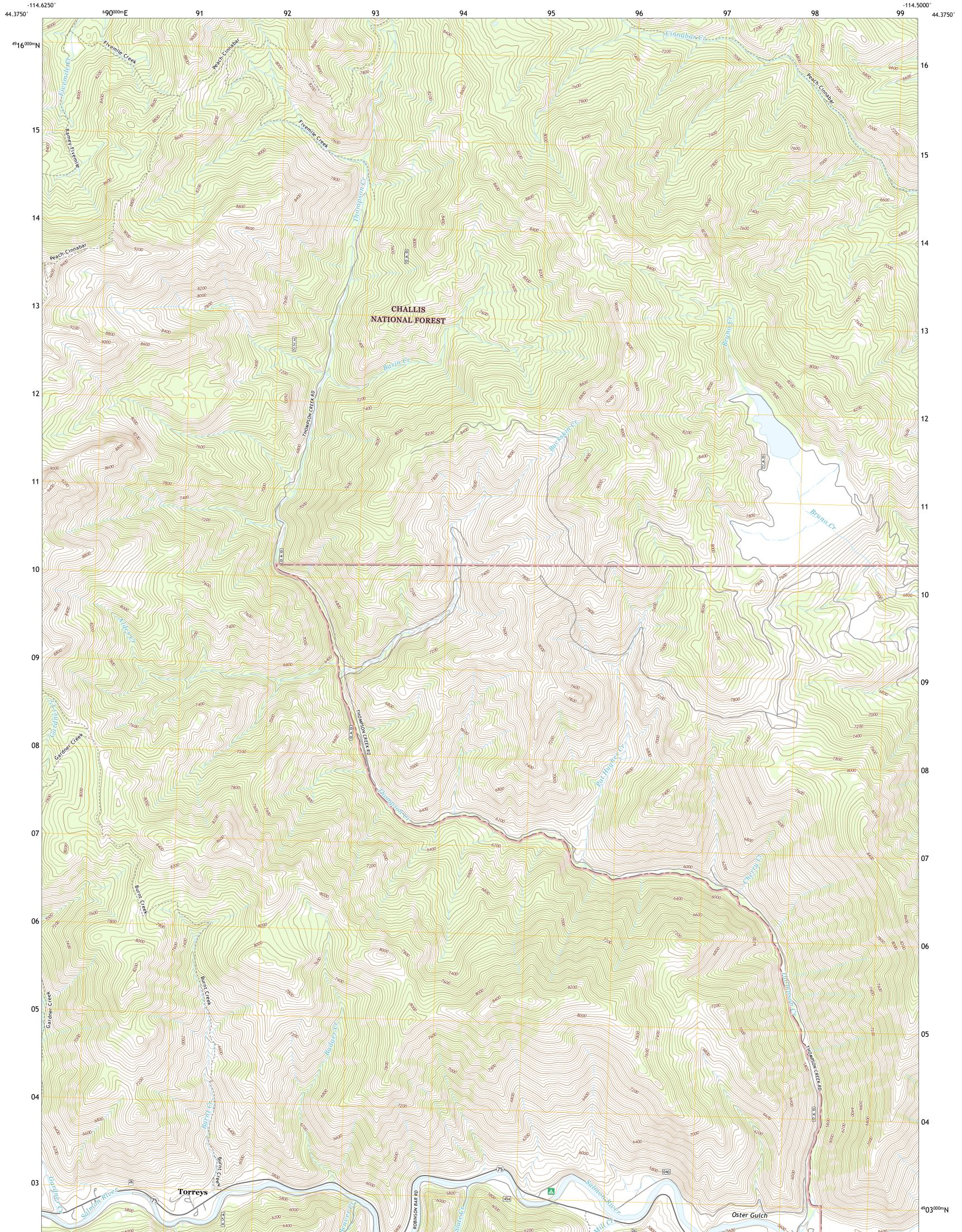


The National Map US Topo

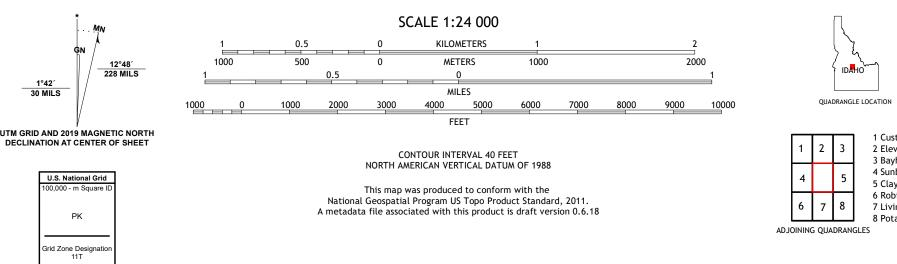
ULSI STRIKE ULSI TRAVIS THOMPSON CREEK QUADRANGLE IDAHO - CUSTER COUNTY 7.5-MINUTE SERIES

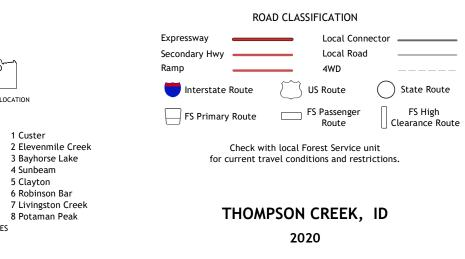




Produced by the United States Geological Survey North American Datum of 1983 (NAD83) World Geodetic System of 1984 (WGS84). Projection and 1 000-meter grid:Universal Transverse Mercator, Zone 11T This map is not a legal document. Boundaries may be generalized for this map scale. Private lands within government reservations may not be shown. Obtain permission before entering private lands.

| Imagery. |        |        |           | NAIP, September 2017 - January 2018 |             |             |            |    |  |
|----------|--------|--------|-----------|-------------------------------------|-------------|-------------|------------|----|--|
| Roads    |        |        |           | U.S.                                | Census      | Bureau,     | 2016       | UT |  |
| Roads    | within | US Fo  | rest Serv | ice Lands                           |             | FSTo        | oo Data    | D  |  |
|          |        |        |           | with limi                           | ed Forest S | ervice upda | ates, 2013 |    |  |
| Names    |        |        |           |                                     |             | GNIS,       | 1979       |    |  |
| Hydrogra | aphy   |        | Na        | tional Hydr                         | ography Da  | taset, 2002 | 2 - 2019   |    |  |
| Contours | s      |        |           | National                            | Elevation I | Dataset, 19 | 99 - 2002  |    |  |
| Boundar  | ies    | Multip | le sour   | ces; see                            | metad       | ata file    | 2016       |    |  |
| Public   | Land   | Survey | System    |                                     |             | BL/         | N, 2019    |    |  |
| Wetland  | s      | FWS    | National  | Wetlands                            | Inventor    | y Not       | Available  |    |  |
|          |        |        |           |                                     |             |             |            |    |  |





## NSN. 76430163X24K44895 NGA REF NO. USGSX24K44895