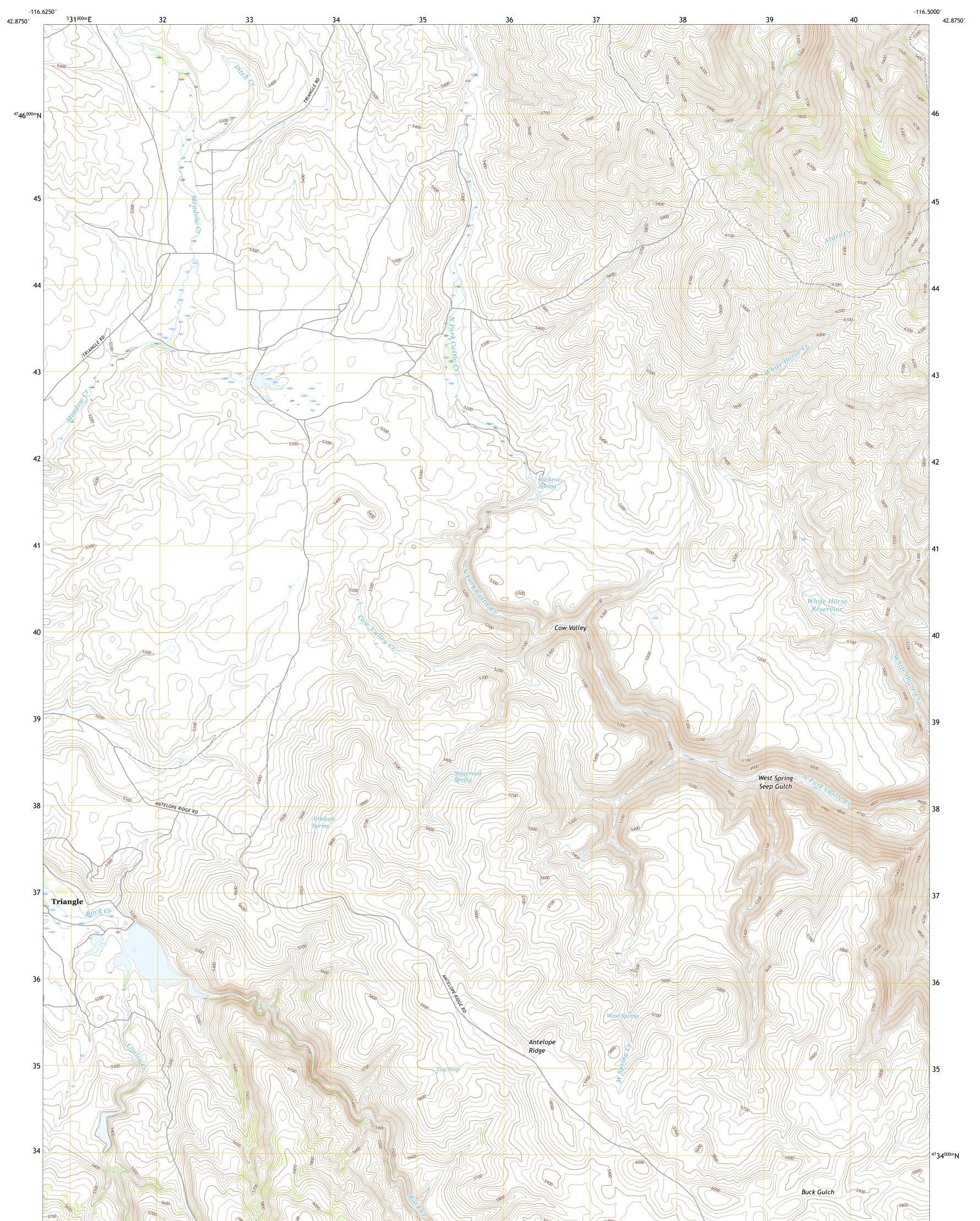



U.S. DEPARTMENT OF THE INTERIOR U.S. GEOLOGICAL SURVEY



TRIANGLE RESERVOIR QUADRANGLE IDAHO - OWYHEE COUNTY 7.5-MINUTE SERIES





Produced by the United States Geological Survey North American Datum of 1983 (NAD83) World Geodetic System of 1984 (WGS84). Projection and 1 000-meter grid:Universal Transverse Mercator, Zone 11T This map is not a legal document. Boundaries may be generalized for this map scale. Private lands within government reservations may not be shown. Obtain permission before entering private lands.

 Imagery......NAIP, May 2017 - January 2018

 Roads.....NaiP, May 2017 - January 2018

 Roads......Naiperstand

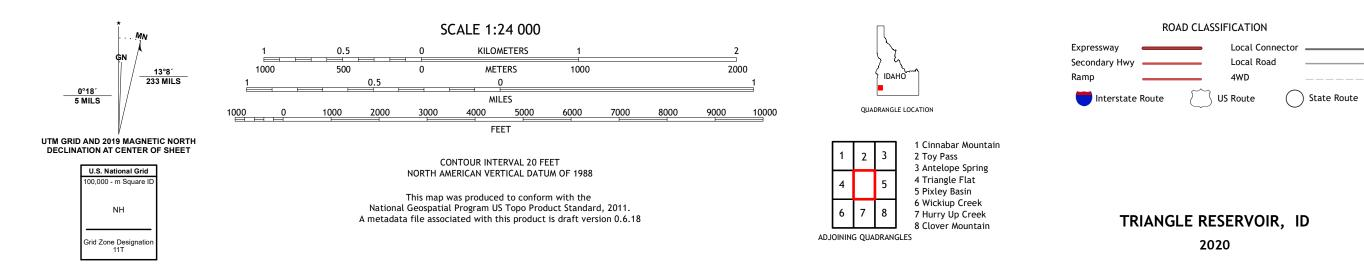
 Hydrography......National Hydrography Dataset, 2004 - 2019

 Contours.....National Elevation Dataset, 2001

 Boundaries......Multiple sources; see metadata file 2017 - 2018

 Public Land Survey System......BLM, 2019

 Wetlands.....FWS National Wetlands Inventory 1983



NSN. 7 6 4 3 0 1 6 3 6 4 8 3 0 NGA REF NO. US GSX24 K 4 5 6 5 7