

TWIN SISTERS QUADRANGLE IDAHO 7.5-MINUTE SERIES

-116.2500°

27

25

24

Buck Mtr 23

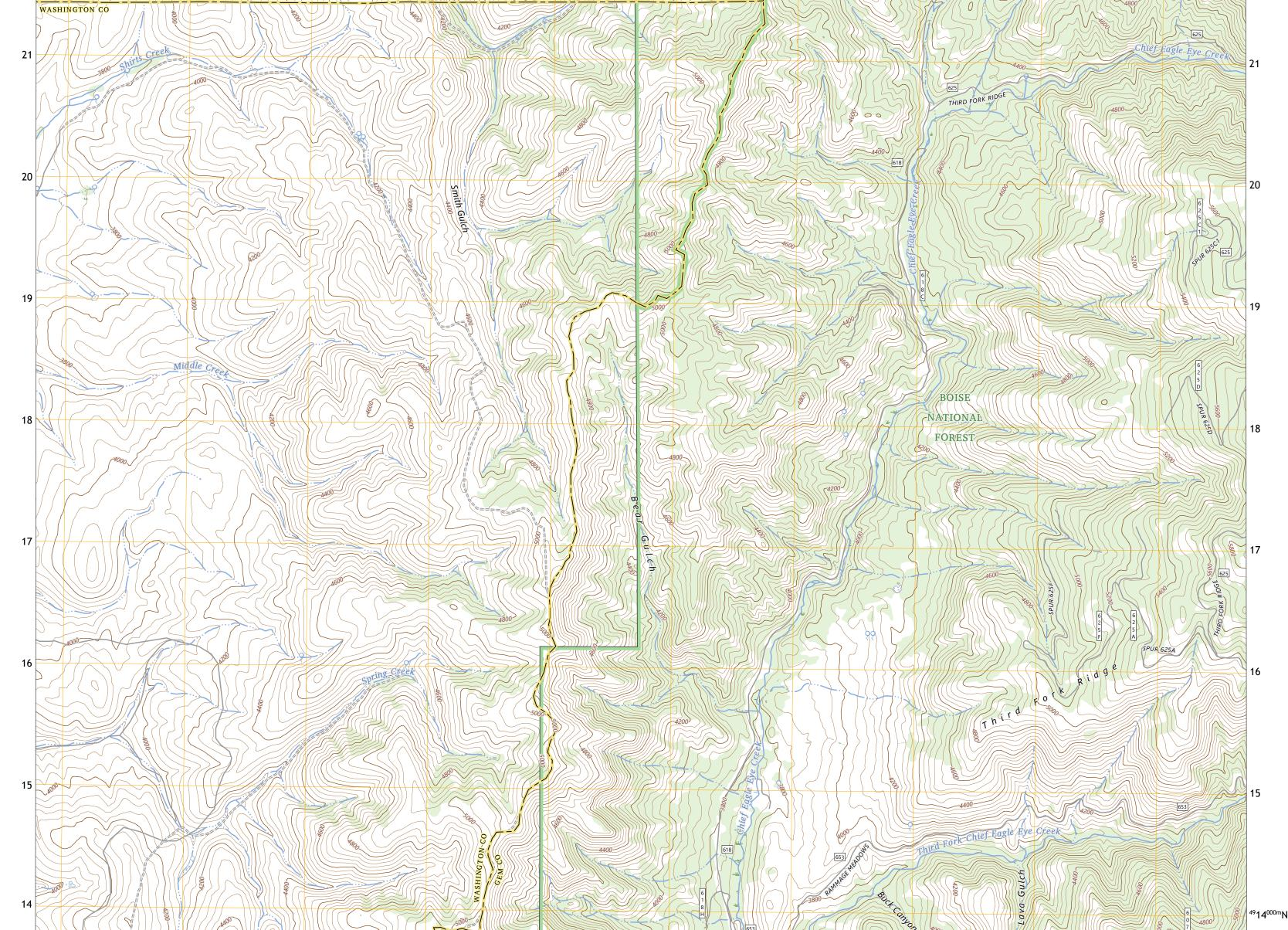
22

44.5000°

23

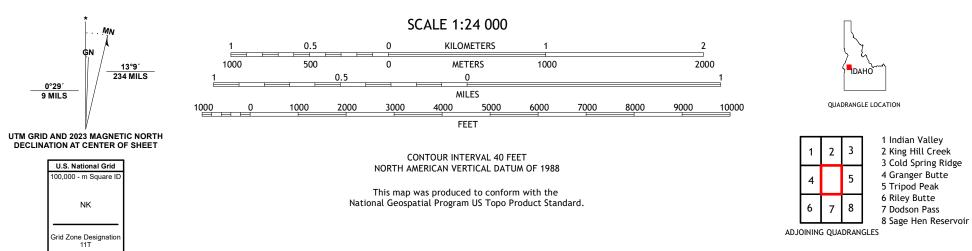
22

ADAMS CO

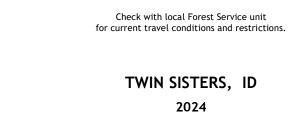




Produced by the United States Geological Survey North American Datum of 1983 (NAD83) World Geodetic System of 1984 (WGS84). Projection and 1 000-meter grid:Universal Transverse Mercator, Zone 11T This map is not a legal document. Boundaries may be generalized for this map scale. Private lands within government reservations may not be shown. Obtain permission before entering private lands.



Expressway Local Connector Secondary Hwy Local Road Ramp 4WD US Route State Route 🛑 Interstate Route FS Passenger FS High Clearance Route FS Primary Route Route



## ROAD CLASSIFICATION