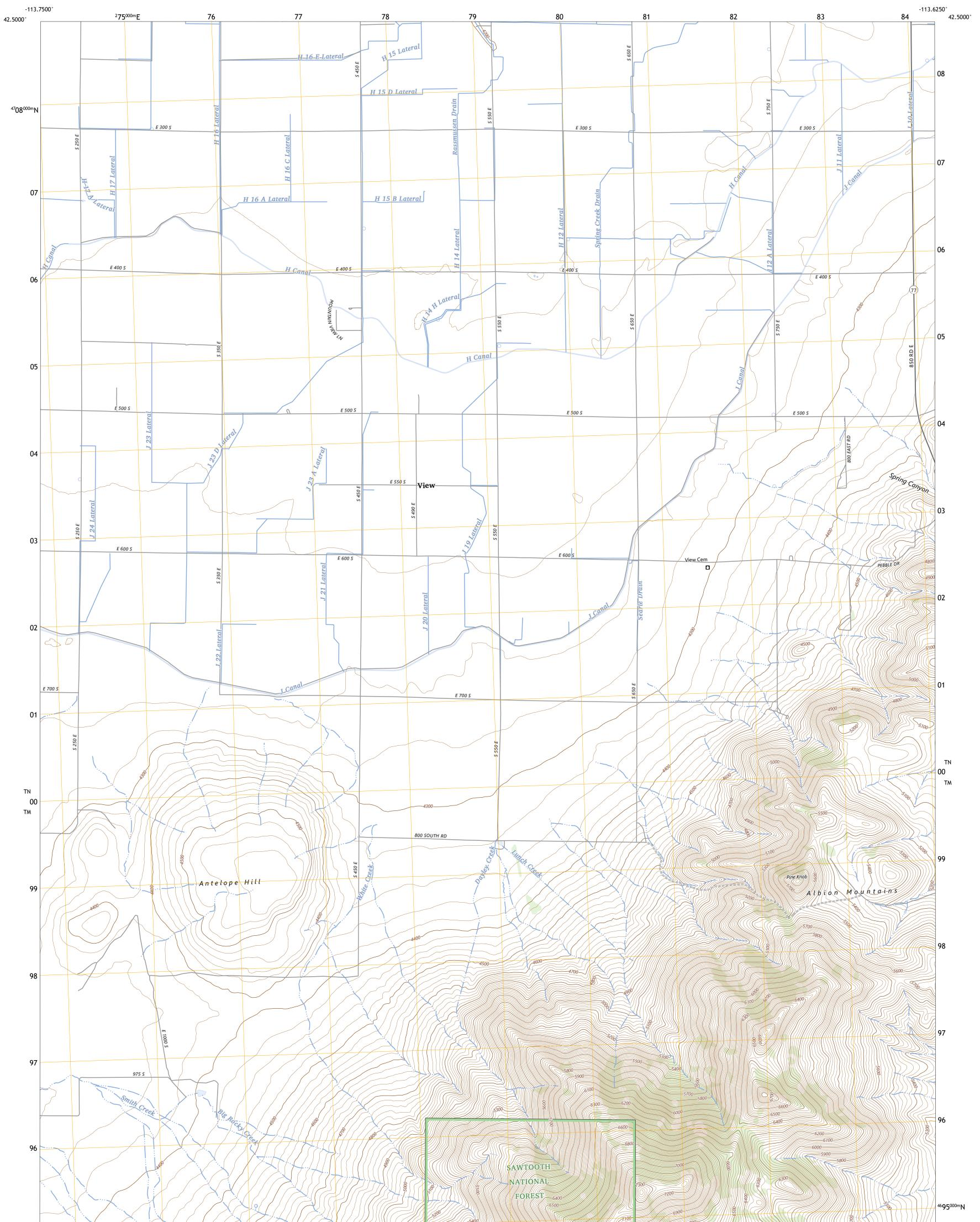






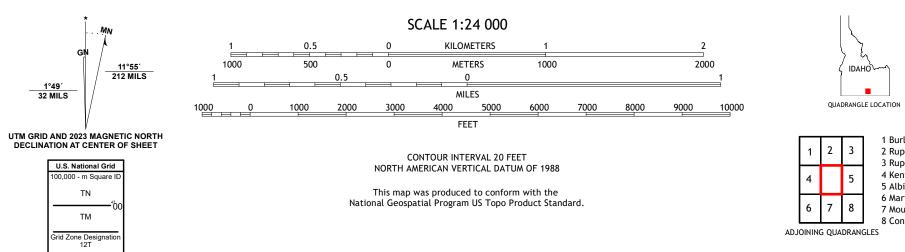
VIEW QUADRANGLE IDAHO - CASSIA COUNTY 7.5-MINUTE SERIES

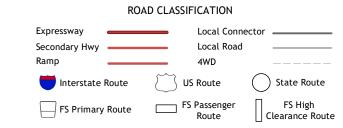




Produced by the United States Geological Survey North American Datum of 1983 (NAD83) World Geodetic System of 1984 (WGS84). Projection and 1 000-meter grid:Universal Transverse Mercator, Zone 12T This map is not a legal document. Boundaries may be generalized for this map scale. Private lands within government reservations may not be shown. Obtain permission before entering private lands.

Imagery.....NAIP, July 2019 - August 2019 Roads.....U.S. Census Bureau, 2016 Roads within US Forest Service Lands......FSTopo Data





Check with local Forest Service unit for current travel conditions and restrictions.

VIEW, ID

2024

1 Burley 2 Rupert 3 Rupert SE

6 Marion SE

7 Mount Harrison 8 Connor Ridge

4 Kenyon 5 Albion