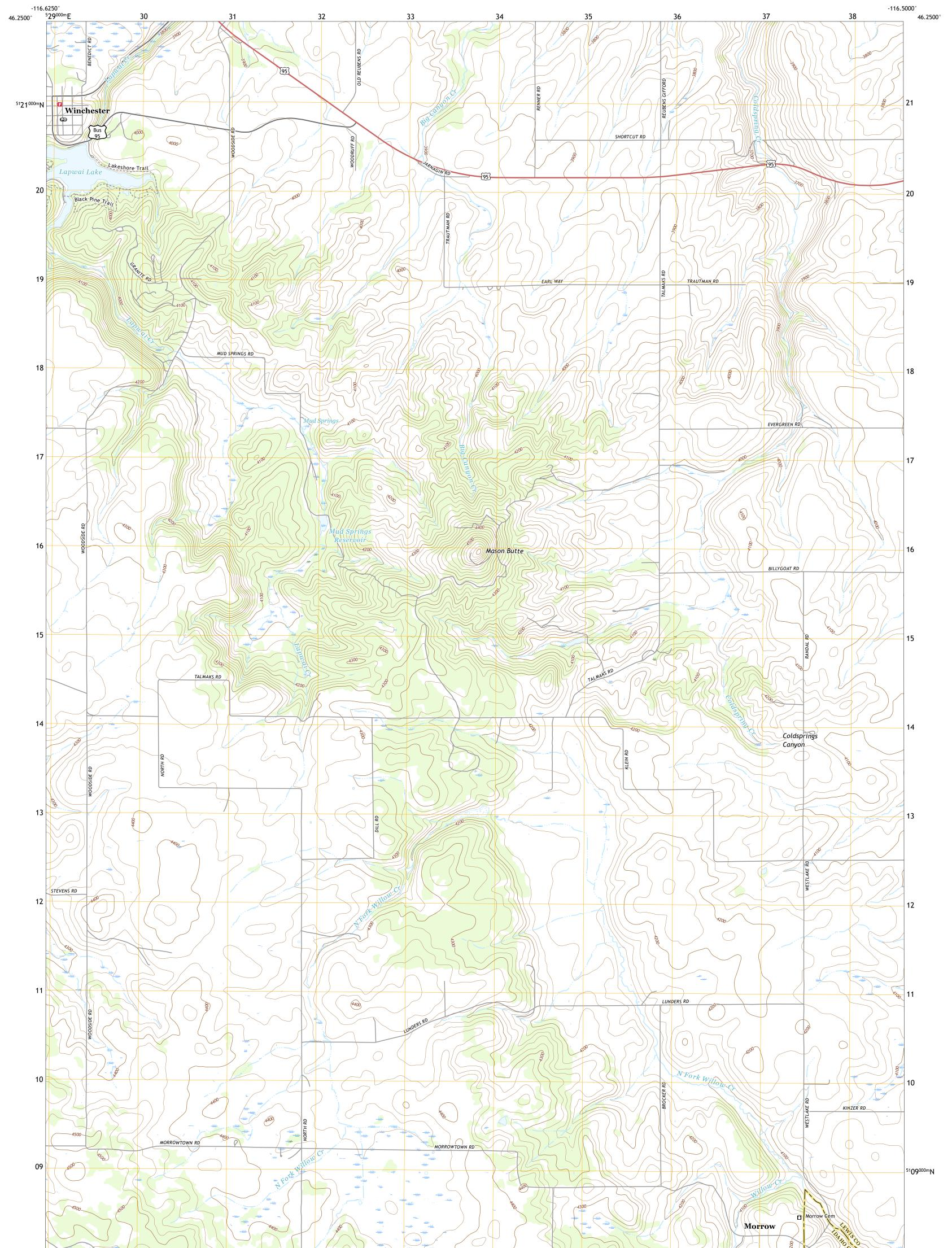



U.S. DEPARTMENT OF THE INTERIOR U.S. GEOLOGICAL SURVEY



WINCHESTER EAST QUADRANGLE IDAHO 7.5-MINUTE SERIES





Produced by the United States Geological Survey North American Datum of 1983 (NAD83) World Geodetic System of 1984 (WGS84). Projection and 1 000-meter grid:Universal Transverse Mercator, Zone 11T This map is not a legal document. Boundaries may be generalized for this map scale. Private lands within government reservations may not be shown. Obtain permission before entering private lands.

 Imagery......NAIP, October 2017 - January 2018

 Roads......U.S.
 Census
 Bureau,
 2016

 Names......GNIS, 1979 - 2019

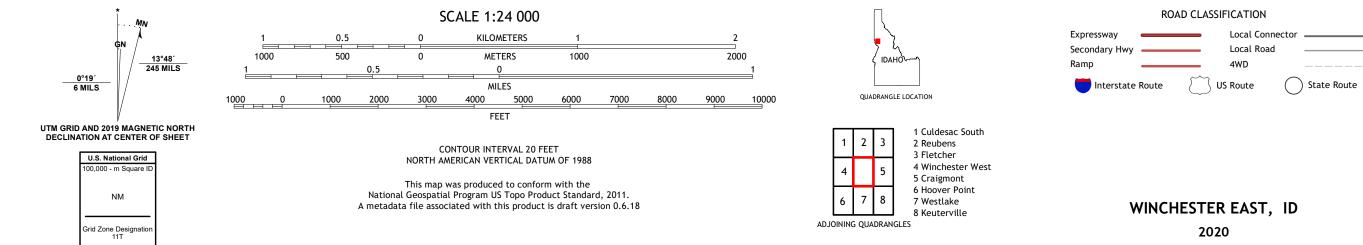
 Hydrography.....National
 Hydrography Dataset,
 2002 - 2019

 Contours.....National
 Hydrography Dataset,
 1999

 Boundaries.....Multiple
 sources;
 see
 metadata
 file
 2017 - 2018

 Public
 Land
 Survey
 System.......BLM,
 2019

 Wetlands.......FWS
 National
 Wetlands
 Inventory
 1981 - 2009



NSN. 76430163X24K49387