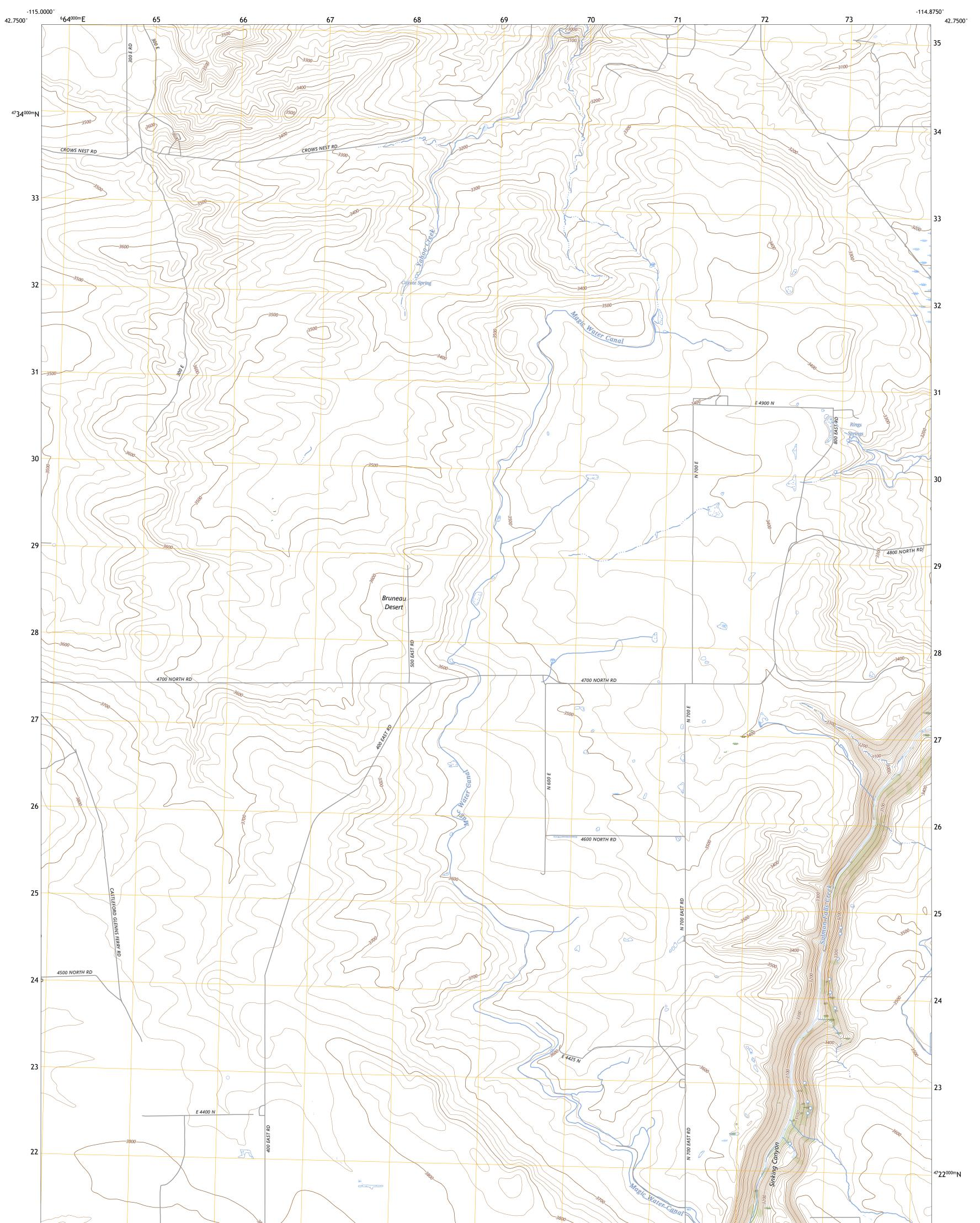



U.S. GEOLOGICAL SURVEY

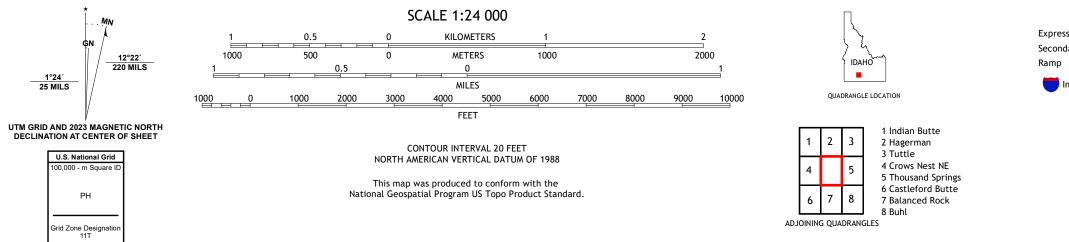
The National Map US Topo

YAHOO CREEK QUADRANGLE IDAHO - TWIN FALLS COUNTY 7.5-MINUTE SERIES





Produced by the United States Geological Survey North American Datum of 1983 (NAD83) World Geodetic System of 1984 (WGS84). Projection and 1 000-meter grid:Universal Transverse Mercator, Zone 11T This map is not a legal document. Boundaries may be generalized for this map scale. Private lands within government reservations may not be shown. Obtain permission before entering private lands.



ROAD CLASSIFICATION Local Connector _____ Expressway Local Road Secondary Hwy _____ 4WD US Route State Route lnterstate Route

YAHOO CREEK, ID

2023

