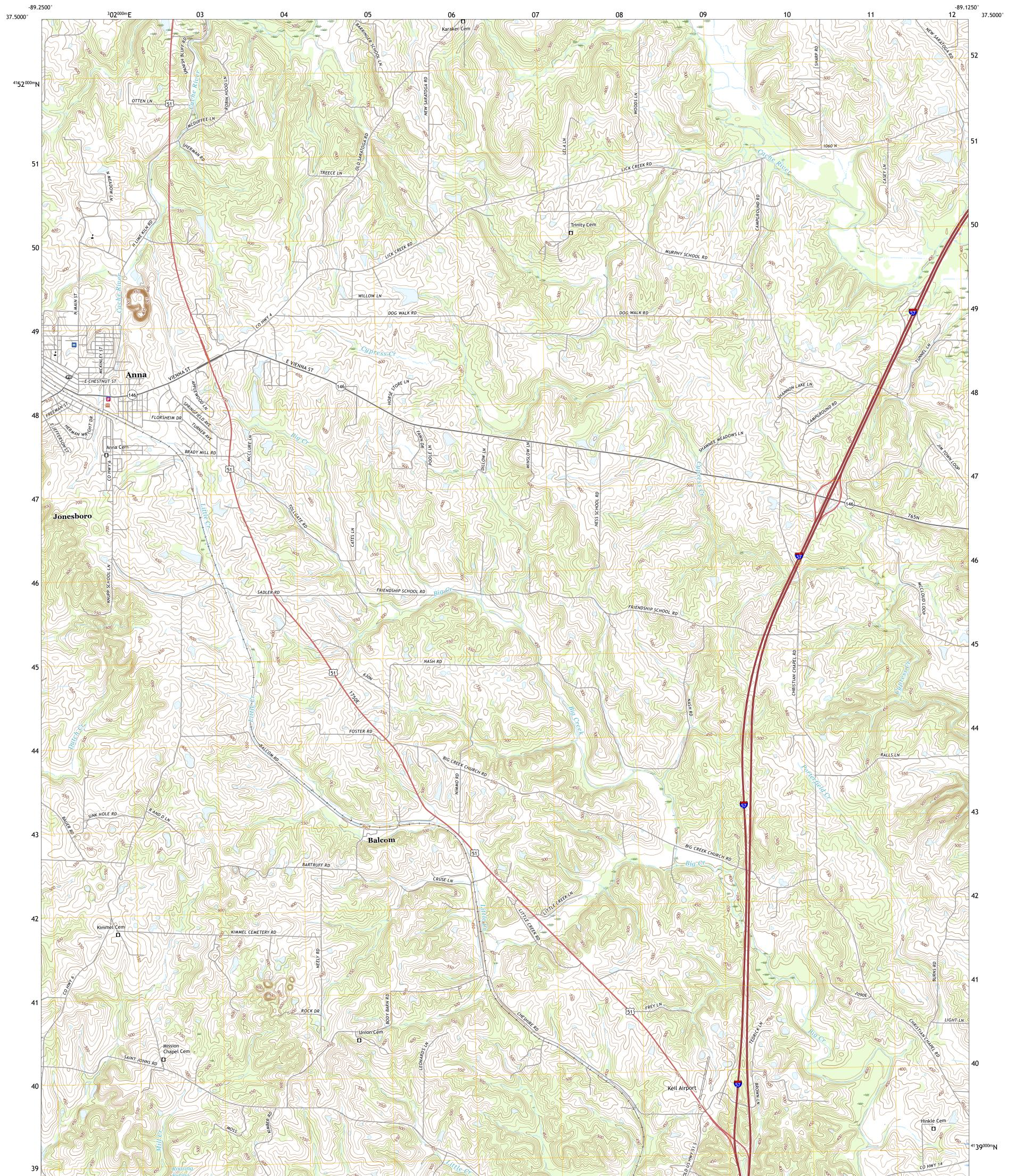


U.S. DEPARTMENT OF THE INTERIOR U.S. GEOLOGICAL SURVEY




ANNA QUADRANGLE 7.5-MINUTE SERIES





Produced by the United States Geological Survey North American Datum of 1983 (NAD83) World Geodetic System of 1984 (WGS84). Projection and 1 000-meter grid:Universal Transverse Mercator, Zone 16S This map is not a legal document. Boundaries may be generalized for this map scale. Private lands within government reservations may not be shown. Obtain permission before entering private lands.



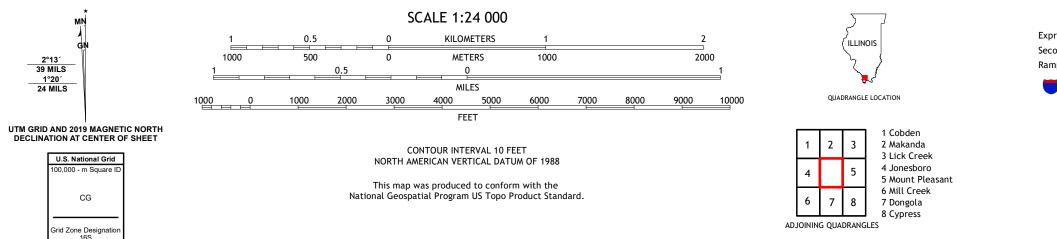
ΜŅ

CG

Grid Zone Designatio 16S

2°13′ 39 MILS

1°20′ 24 MILS



ROAD CLASSIFICATION Local Connector Expressway Local Road Secondary Hwy 🗕 _____ Ramp 4WD _____ US Route State Route Interstate Route

ANNA, IL

2021

