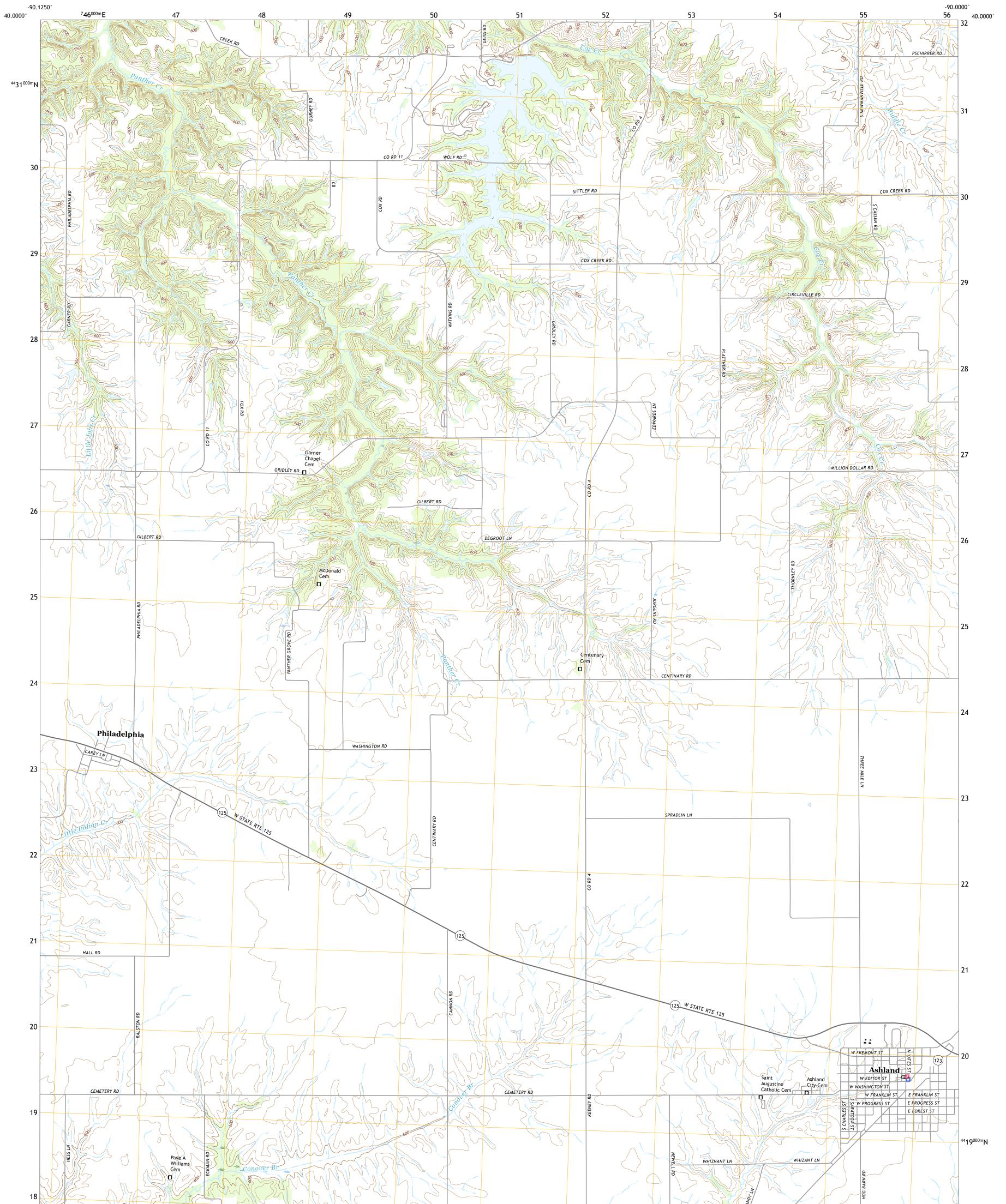


U.S. DEPARTMENT OF THE INTERIOR U.S. GEOLOGICAL SURVEY



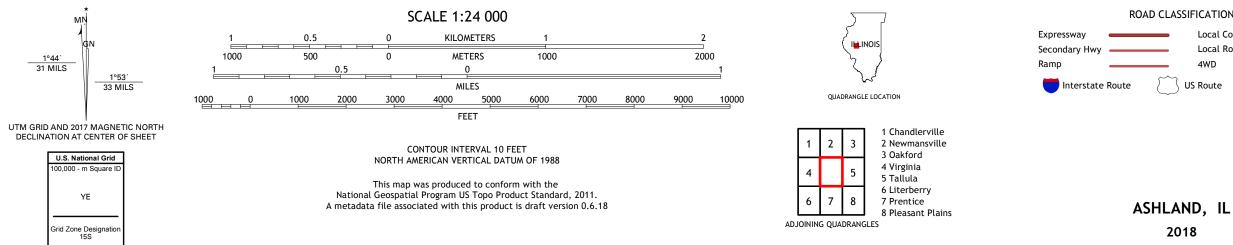
ASHLAND QUADRANGLE ILLINOIS - CASS COUNTY 7.5-MINUTE SERIES






Produced by the United States Geological Survey North American Datum of 1983 (NAD83) World Geodetic System of 1984 (WGS84). Projection and 1 000-meter grid:Universal Transverse Mercator, Zone 155 This map is not a legal document. Boundaries may be generalized for this map scale. Private lands within government reservations may not be shown. Obtain permission before entering private lands.

Imagery..... Roads...... Names.....NAIP, August 2015 - October 2015 U.S. Census Bureau, 2017GNIS, 1980 - 2016 Names......GNN, 1980 - 2016 Hydrography.....GNN, 1980 - 2016 Contours.....National Hydrography Dataset, 2004 - 2011 Contours.....National Elevation Dataset, 2008 Boundaries.....Multiple sources; see metadata file 2014 - 2016 Public Land Survey System......BLM, 2017 Wetlands......FWS National Wetlands Inventory 1983 - 1986





NSN. 7643016364979