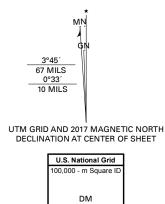
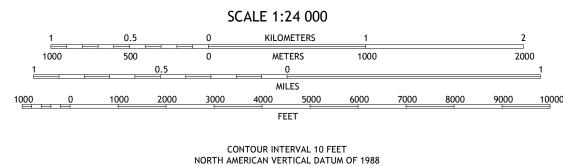


National

Wetlands



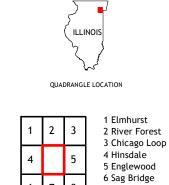
Grid Zone Designati 16T



This map was produced to conform with the

National Geospatial Program US Topo Product Standard, 2011.

A metadata file associated with this product is draft version 0.6.18



ADJOINING QUADRANGLES

7 Palos Park

8 Blue Island

