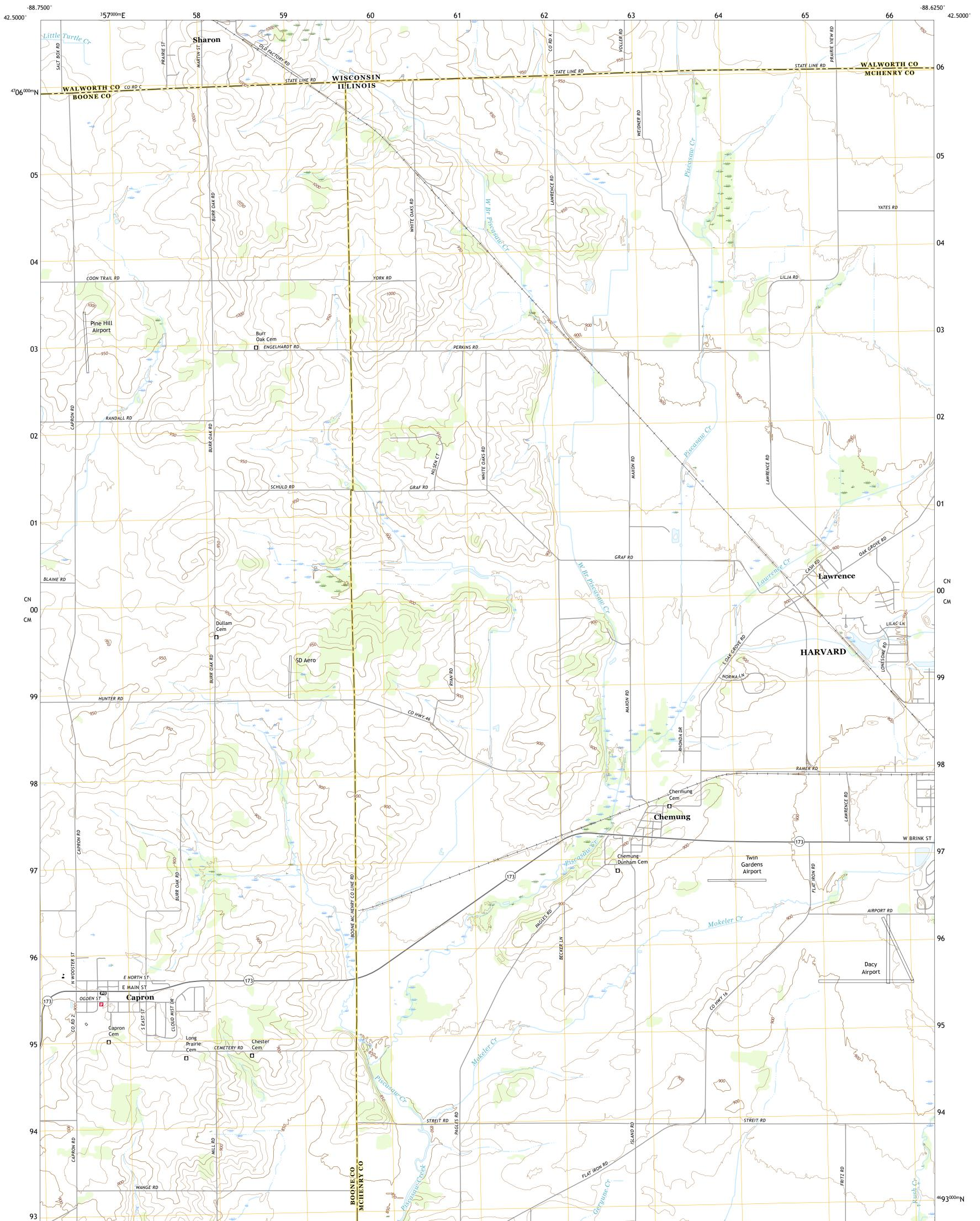
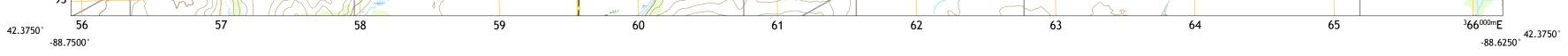


U.S. DEPARTMENT OF THE INTERIOR U.S. GEOLOGICAL SURVEY



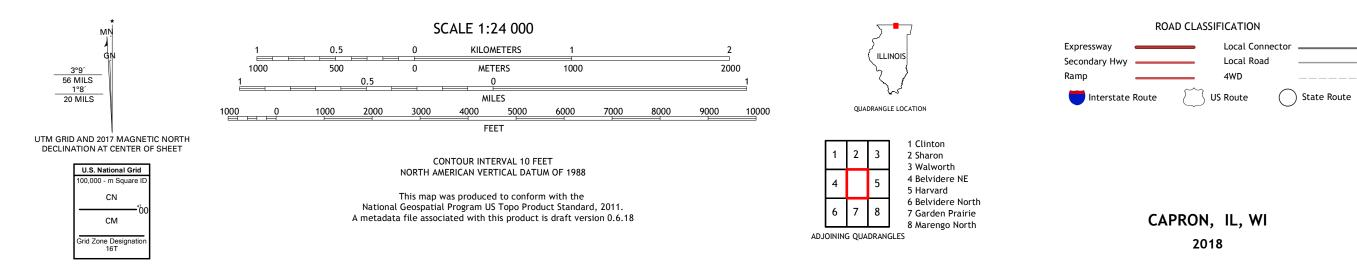
CAPRON QUADRANGLE ILLINOIS - WISCONSIN 7.5-MINUTE SERIES





Produced by the United States Geological Survey North American Datum of 1983 (NAD83) World Geodetic System of 1984 (WGS84). Projection and 1 000-meter grid:Universal Transverse Mercator, Zone 16T This map is not a legal document. Boundaries may be generalized for this map scale. Private lands within government reservations may not be shown. Obtain permission before entering private lands.

Imagery......NAIP, July 2015 - November 2015Roads......NAIP, July 2015 - 2017Names......GNIS, 1980 - 2017Hydrography.....National Hydrography Dataset, 2002 - 2016Contours.....National Elevation Dataset, 2009 - 2015Boundaries.....Multiple sources; see metadata file 2014 - 2016Public Land Survey System......BLM, 2014 - 2017Wetlands.....FWS National Wetlands Inventory 1980 - 2010



NSN. 7 6 4 3 0 1 6 3 6 5 0 8 6 NGA REF NO. US GS X 2 4 K 7 2 2 0