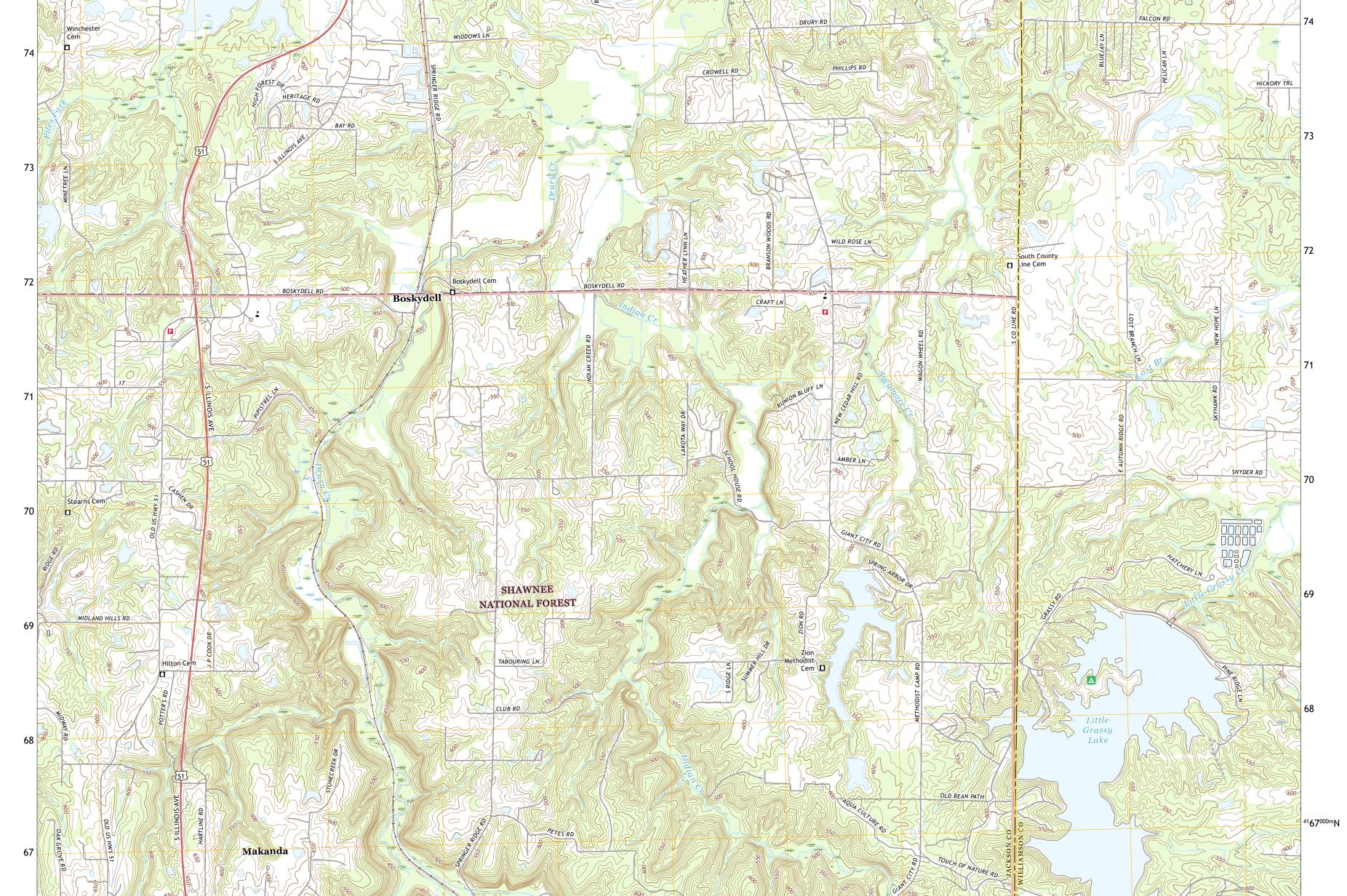
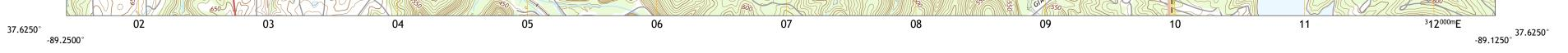
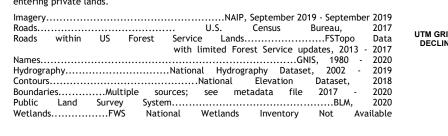


MORNINGGLORY RD CO RD 16 75 E PLEASANT HILL RD 





Produced by the United States Geological Survey North American Datum of 1983 (NAD83) World Geodetic System of 1984 (WGS84). Projection and 1 000-meter grid:Universal Transverse Mercator, Zone 16S This map is not a legal document. Boundaries may be generalized for this map scale. Private lands within government reservations may not be shown. Obtain permission before entering private lands.



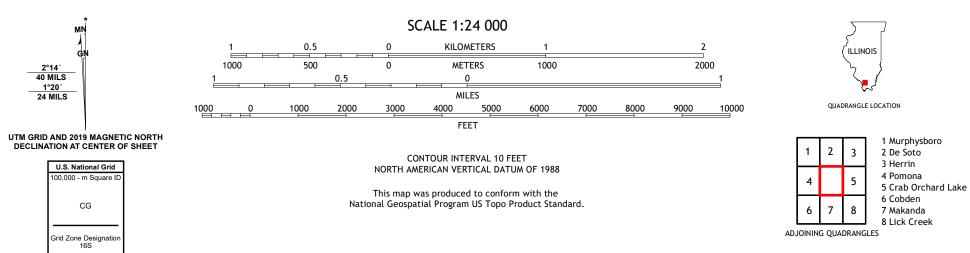
MN

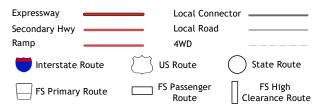
CG

2°14′ 40 MILS

1°20′ 24 MILS

Carbondale Reservoir

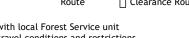




2021

ROAD CLASSIFICATION





78

77

75

NSN. 7643016365088 NGA REF NO. US GS X 24 K 7 249