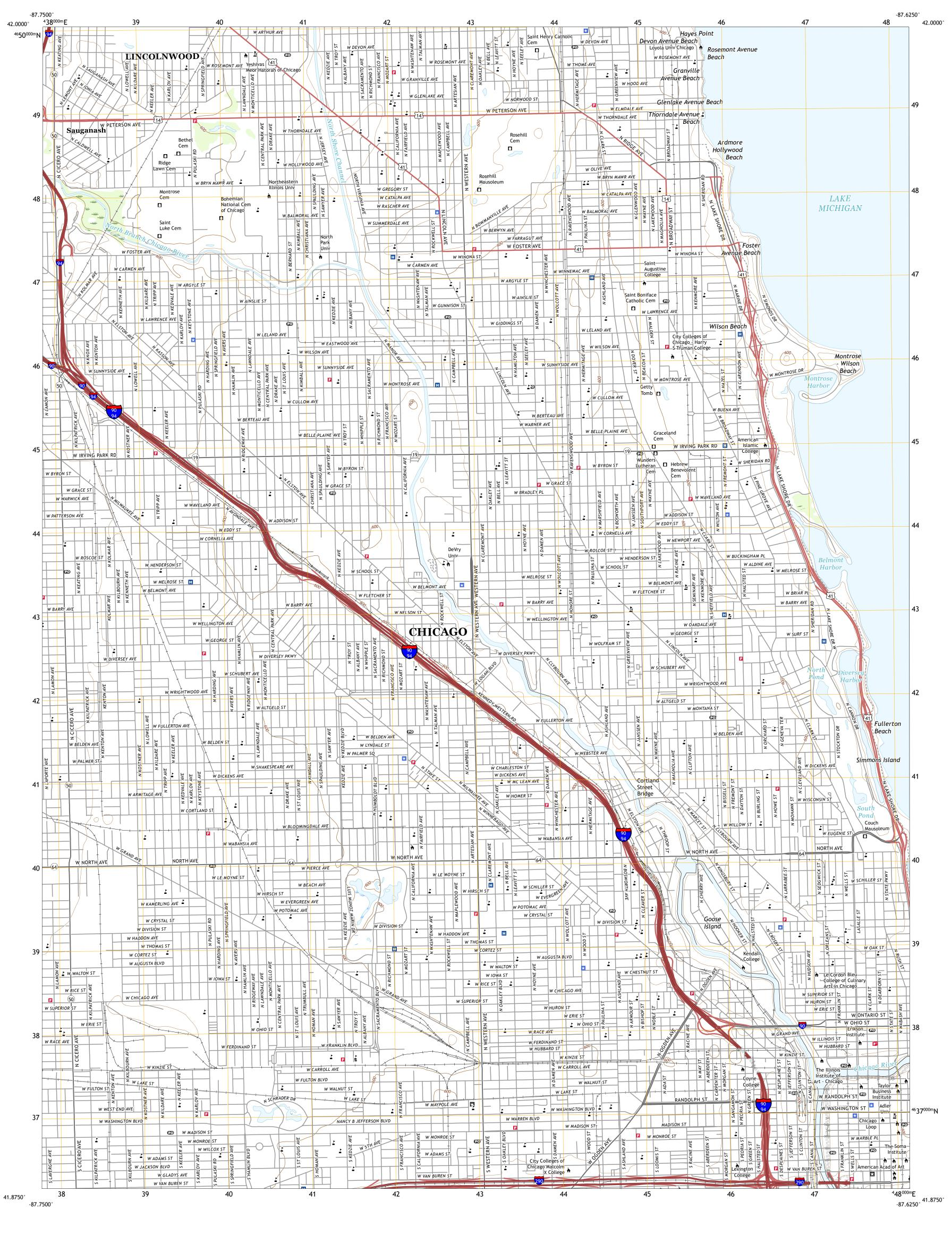

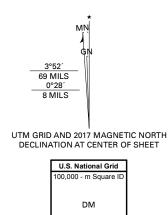
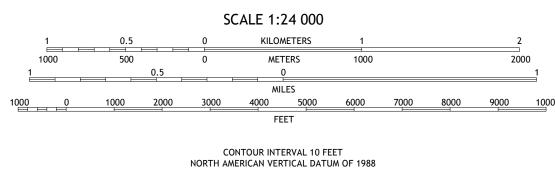
7.5-MINUTE SERIES







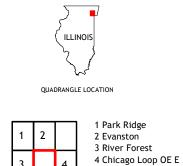
Grid Zone Designat



This map was produced to conform with the

National Geospatial Program US Topo Product Standard, 2011.

A metadata file associated with this product is draft version 0.6.18



ADJOINING QUADRANGLES

5 Berwyn

6 Englewood

7 Jackson Park

