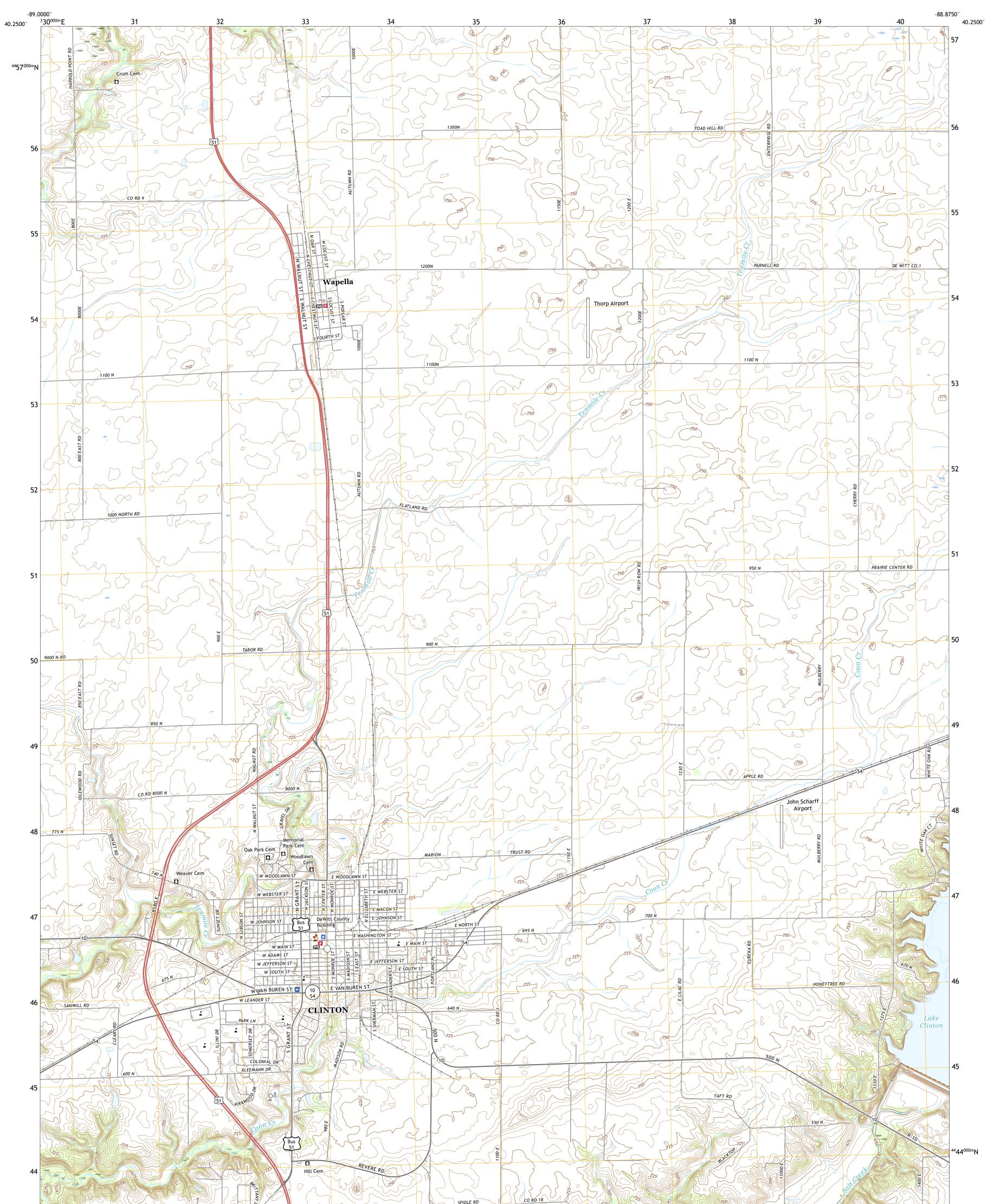
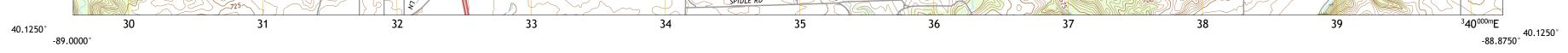


## U.S. DEPARTMENT OF THE INTERIOR U.S. GEOLOGICAL SURVEY

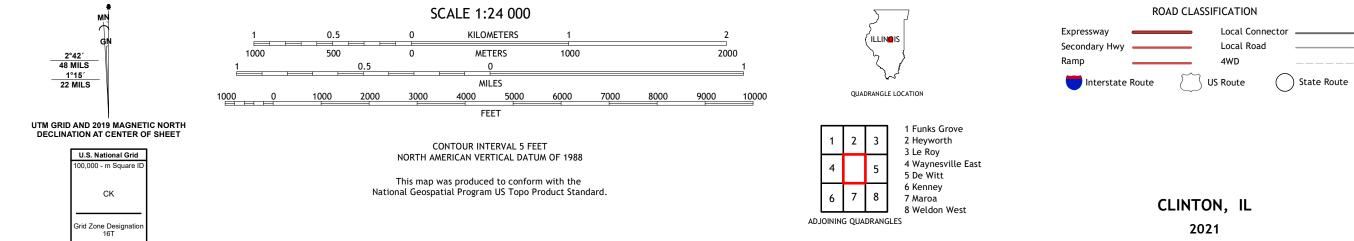


CLINTON QUADRANGLE ILLINOIS - DE WITT COUNTY 7.5-MINUTE SERIES





Produced by the United States Geological Survey North American Datum of 1983 (NAD83) World Geodetic System of 1984 (WGS84). Projection and 1 000-meter grid:Universal Transverse Mercator, Zone 16T This map is not a legal document. Boundaries may be generalized for this map scale. Private lands within government reservations may not be shown. Obtain permission before entering private lands.



## NSN. 7 6 4 3 0 1 6 3 6 5 1 3 4 NGA REF NO. US GSX24 K 9 2 1 1