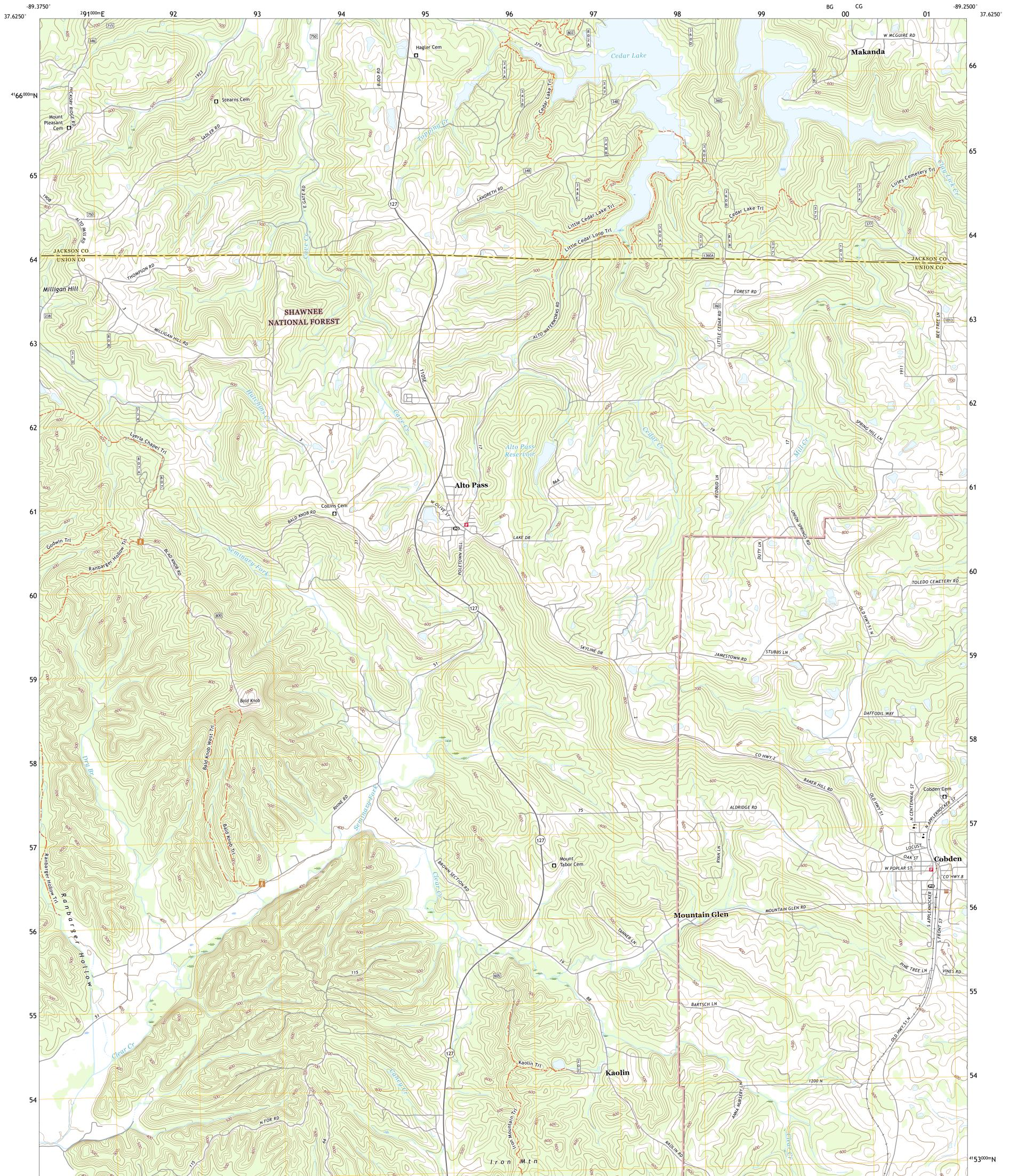


The National Map US Topo

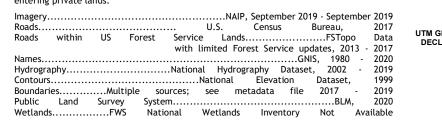
USSEST SEPARCE USSEST

COBDEN QUADRANGLE ILLINOIS 7.5-MINUTE SERIES





Produced by the United States Geological Survey North American Datum of 1983 (NAD83) World Geodetic System of 1984 (WGS84). Projection and 1 000-meter grid:Universal Transverse Mercator, Zone 165 This map is not a legal document. Boundaries may be generalized for this map scale. Private lands within government reservations may not be shown. Obtain permission before entering private lands.



ΜŅ

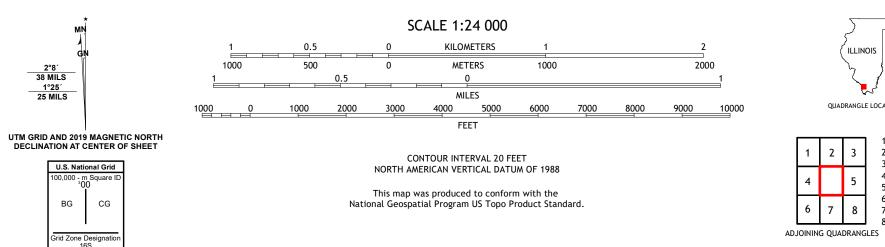
0,000 - m Squar

Grid Zone Designati 16S

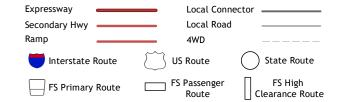
BG

2°8´ 38 MILS

1°25′ 25 MILS



ROAD CLASSIFICATION



ILLINOIS

QUADRANGLE LOCATION

3

5

8

1 Gorham

2 Pomona 3 Carbondale

4 Wolf Lake

5 Makanda

7 Jonesboro

6 Ware

8 Anna

Check with local Forest Service unit for current travel conditions and restrictions.



2021