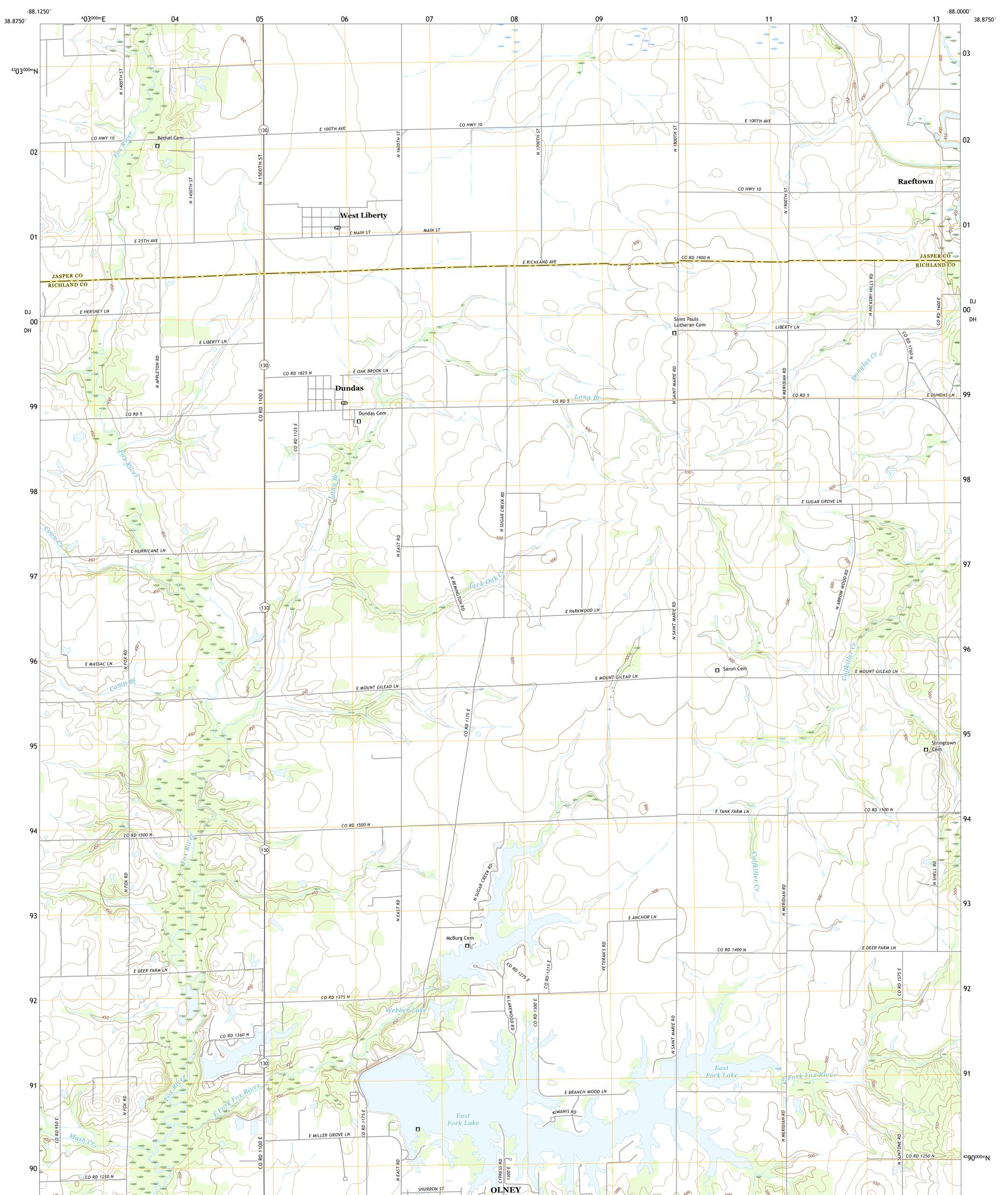


## U.S. DEPARTMENT OF THE INTERIOR U.S. GEOLOGICAL SURVEY

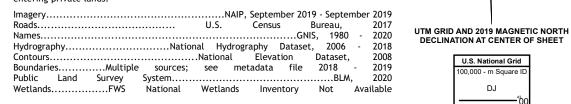


DUNDAS QUADRANGLE ILLINOIS 7.5-MINUTE SERIES





Produced by the United States Geological Survey North American Datum of 1983 (NAD83) World Geodetic System of 1984 (WGS84). Projection and 1 000-meter grid:Universal Transverse Mercator, Zone 16S This map is not a legal document. Boundaries may be generalized for this map scale. Private lands within government reservations may not be shown. Obtain permission before entering private lands.



MN (

U.S. National Grid 100,000 - m Square ID

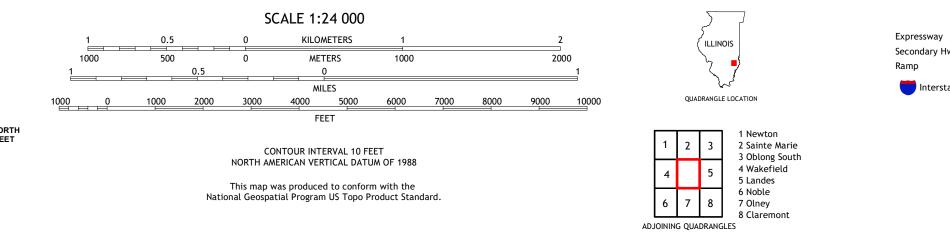
DJ

DH

Grid Zone Designation 16S

3°11′ 57 MILS

0°40′ 12 MILS



ROAD CLASSIFICATION Expressway Local Connector Local Road Secondary Hwy 🗕 \_\_\_\_\_ 4WD US Route State Route lnterstate Route

DUNDAS, IL

2021