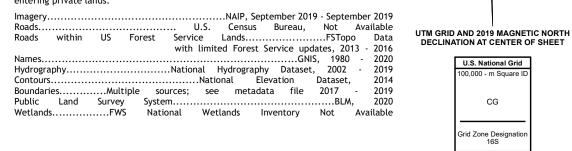




Produced by the United States Geological Survey North American Datum of 1983 (NAD83) World Geodetic System of 1984 (WGS84). Projection and 1 000-meter grid:Universal Transverse Mercator, Zone 16S This map is not a legal document. Boundaries may be generalized for this map scale. Private lands within government reservations may not be shown. Obtain permission before entering private lands.

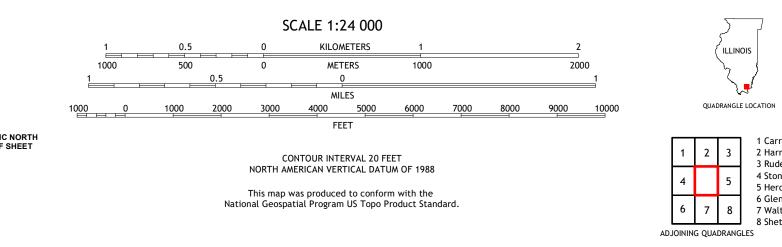


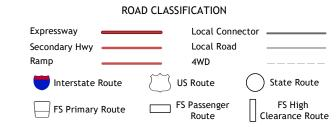
MŅ (

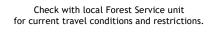
CG

2°41′ 48 MILS

0°57′ 17 MILS







1 Carrier Mills

2 Harrisburg

3 Rudement

4 Stonefort 5 Herod

6 Glendale

7 Waltersburg

8 Shetlerville



