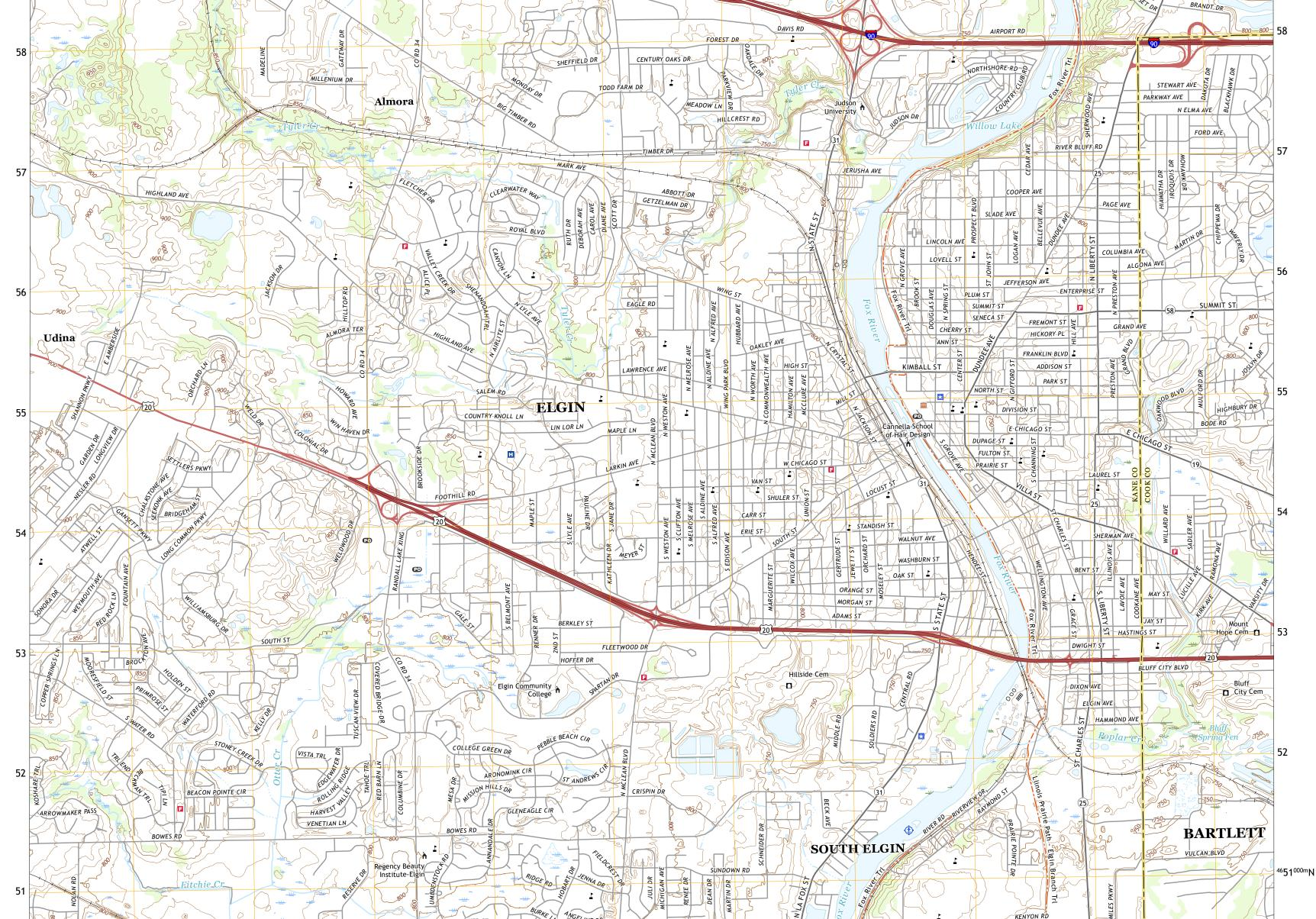


MES RD

TOLLGATE RD

) 90 H



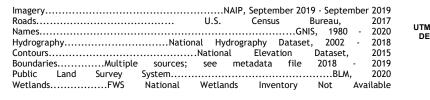


Produced by the United States Geological Survey North American Datum of 1983 (NAD83) World Geodetic System of 1984 (WGS84). Projection and 1 000-meter grid:Universal Transverse Mercator, Zone 16T This map is not a legal document. Boundaries may be generalized for this map scale. Private lands within government reservations may not be shown. Obtain permission before entering private lands.

62

61

59



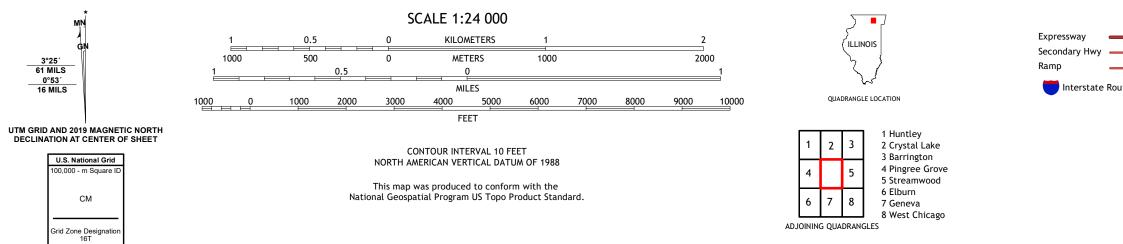
MN

0,000 - m Squa

СМ

3°25´ 61 MILS

0°53′ 16 MILS





ELGIN, IL

2021

42.1250°

62

61

60

59