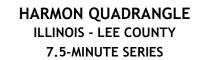
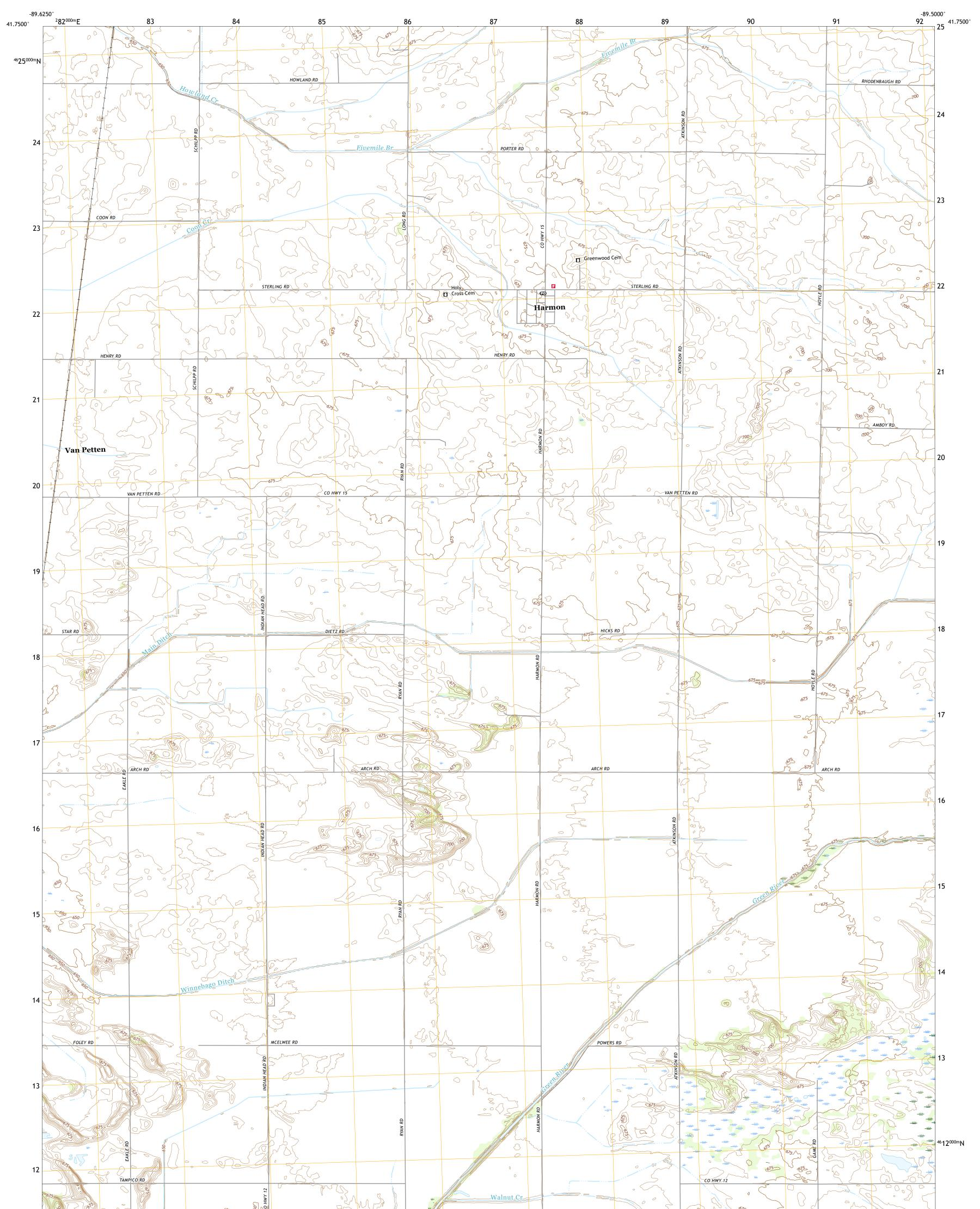


The National Map US Topo







Produced by the United States Geological Survey North American Datum of 1983 (NAD83) World Geodetic System of 1984 (WGS84). Projection and 1 000-meter grid:Universal Transverse Mercator, Zone 16T This map is not a legal document. Boundaries may be generalized for this map scale. Private lands within government reservations may not be shown. Obtain permission before entering private lands.

 Imagery......NAIP, August 2019 - August 2019

 Roads......NAIP, August 2019 - August 2019

 Roads......Naional U.S. Census Bureau, 2017

 Names......GNIS, 1980 - 2020

 Hydrography......Say

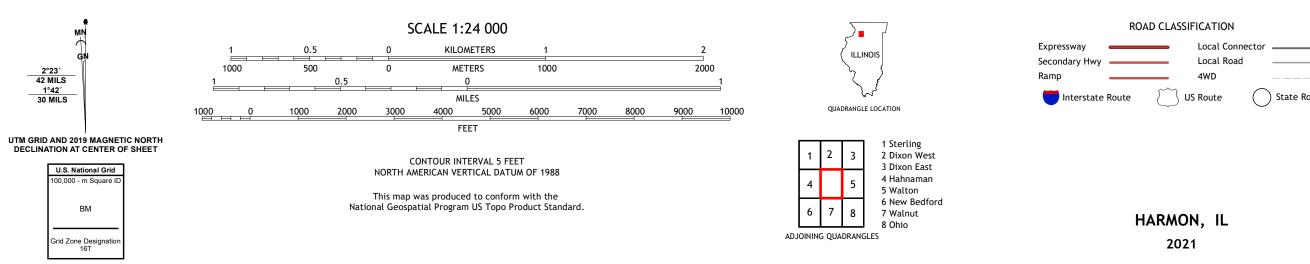
 National Hydrography Dataset, 2005 - 2018

 Contours.....National Elevation Dataset, 2015

 Boundaries.....Multiple sources; see metadata file 2018 - 2019

 Public Land Survey System......BLM, 2020

 Wetlands......FWS National Wetlands Inventory Not Available



State Route

4WD