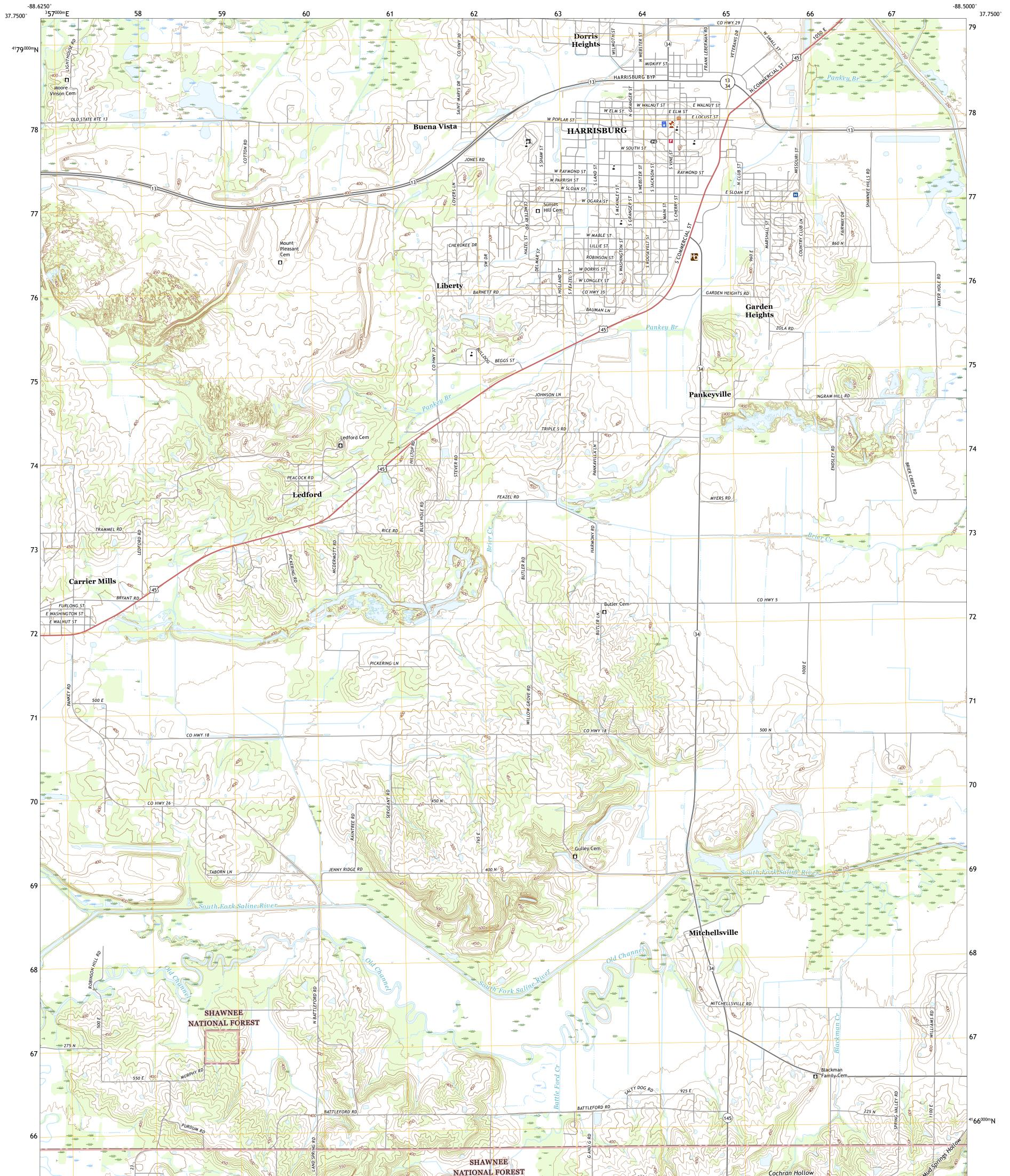



U.S. DEPARTMENT OF THE INTERIOR U.S. GEOLOGICAL SURVEY



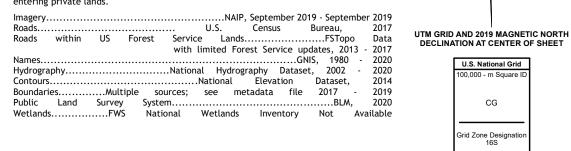
USSI STRATE

HARRISBURG QUADRANGLE ILLINOIS - SALINE COUNTY 7.5-MINUTE SERIES





Produced by the United States Geological Survey North American Datum of 1983 (NAD83) World Geodetic System of 1984 (WGS84). Projection and 1 000-meter grid: Universal Transverse Mercator, Zone 16S This map is not a legal document. Boundaries may be generalized for this map scale. Private lands within government reservations may not be shown. Obtain permission before entering private lands.

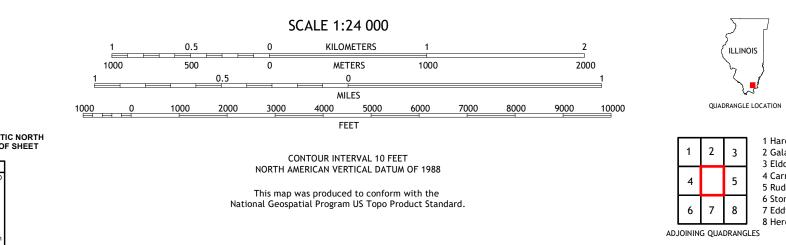


MŅ (

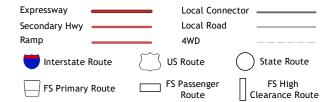
CG

2°42′ 48 MILS

0°57′ 17 MILS



ROAD CLASSIFICATION



Check with local Forest Service unit for current travel conditions and restrictions.

1 Harco 2 Galatia

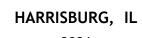
3 Eldorado

5 Rudement

6 Stonefort 7 Eddyville

8 Herod

4 Carrier Mills



2021