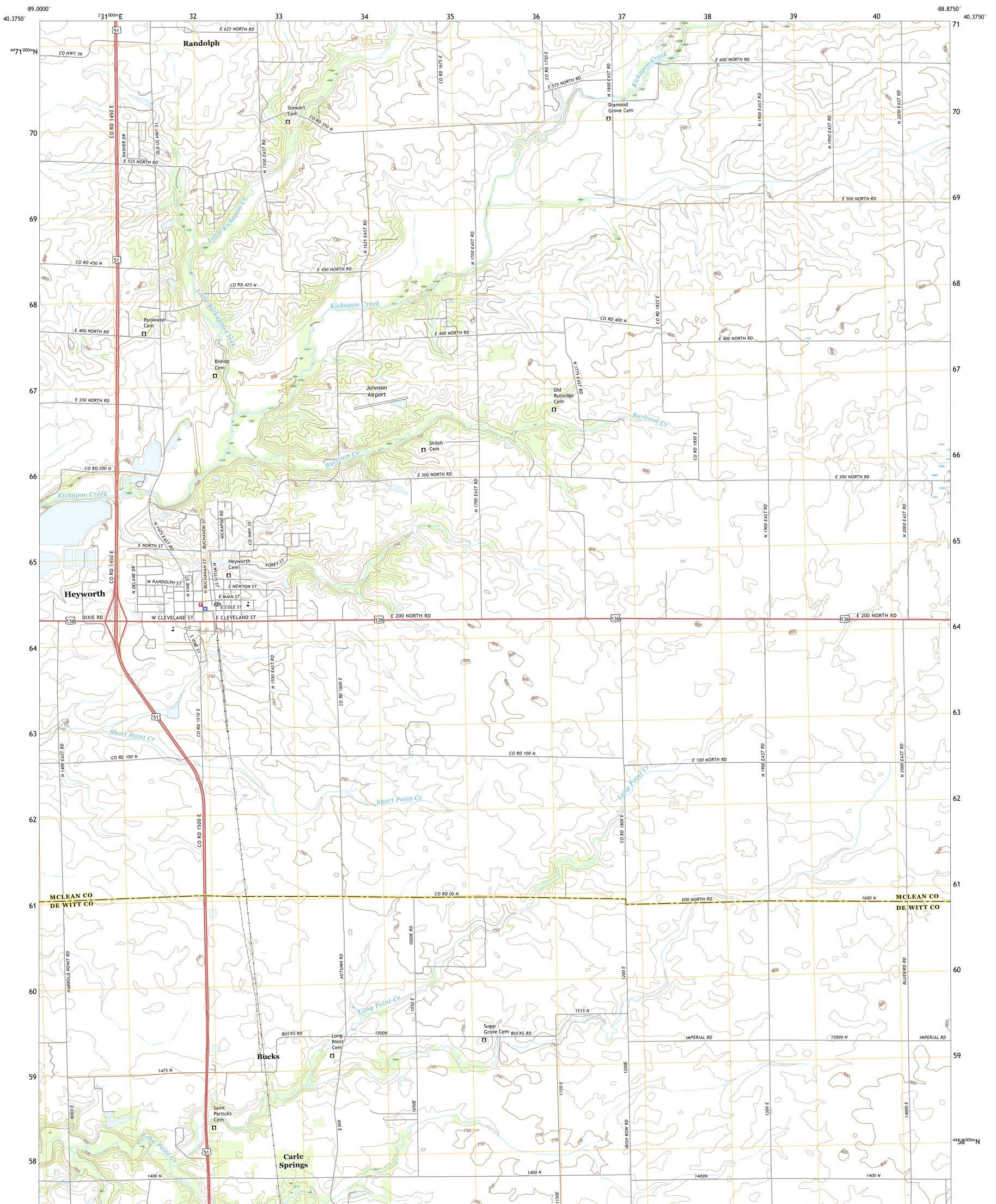
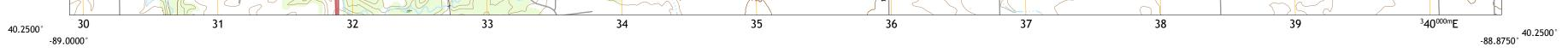


U.S. DEPARTMENT OF THE INTERIOR U.S. GEOLOGICAL SURVEY



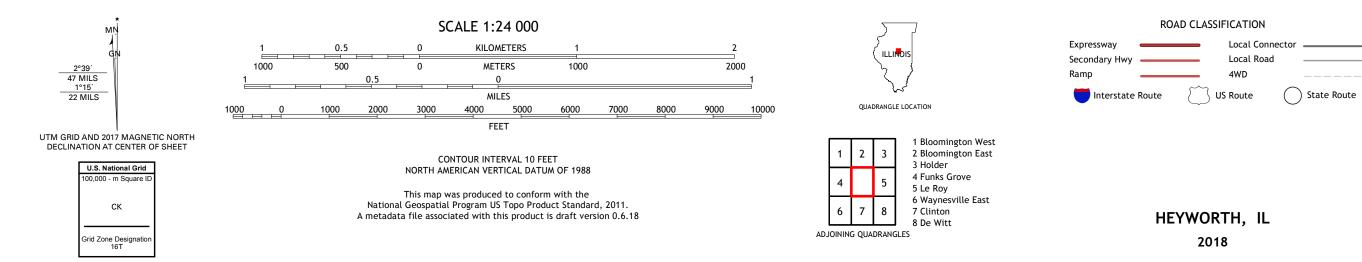
HEYWORTH QUADRANGLE ILLINOIS 7.5-MINUTE SERIES





Produced by the United States Geological Survey North American Datum of 1983 (NAD83) World Geodetic System of 1984 (WGS84). Projection and 1 000-meter grid:Universal Transverse Mercator, Zone 16T This map is not a legal document. Boundaries may be generalized for this map scale. Private lands within government reservations may not be shown. Obtain permission before entering private lands.

Imagery......NAIP, July 2015 - October 2015Roads......U.S.CensusNames......GNIS, 1980 - 2016Hydrography.....National Hydrography Dataset, 2006 - 2015Contours.....National Elevation Dataset, 2012 - 2017Boundaries.....Multiple sources; see metadata file 2014 - 2016Public Land Survey System.....BLM, 2017Wetlands.....FWS National Wetlands Inventory 1983 - 1985



NSN. 7643016365359 NGA REF NO. USGSX24K20269