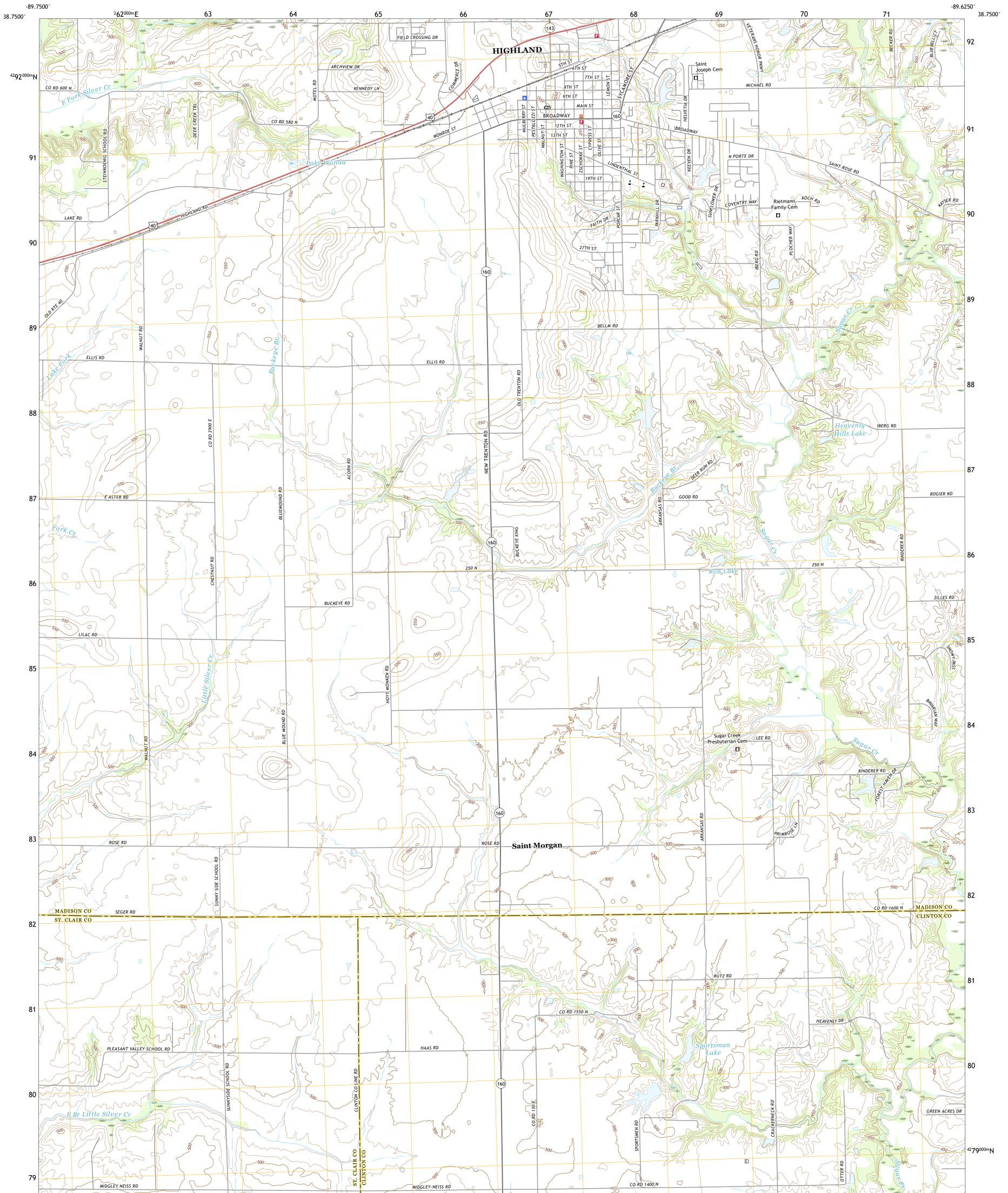
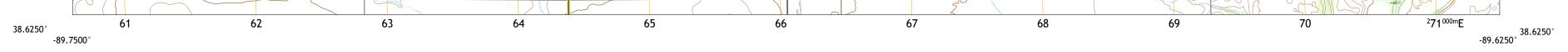


U.S. DEPARTMENT OF THE INTERIOR U.S. GEOLOGICAL SURVEY



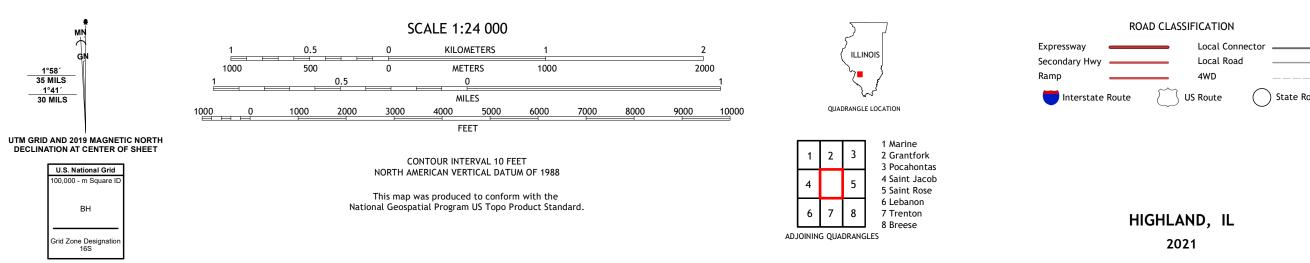
HIGHLAND QUADRANGLE ILLINOIS 7.5-MINUTE SERIES





Produced by the United States Geological Survey North American Datum of 1983 (NAD83) World Geodetic System of 1984 (WGS84). Projection and 1 000-meter grid:Universal Transverse Mercator, Zone 16S This map is not a legal document. Boundaries may be generalized for this map scale. Private lands within government reservations may not be shown. Obtain permission before entering private lands.

Imagery..... Roads..... Names.....NAIP, July 2019 - July 2019U.S. Census Bureau, 2017GNIS, 1980 - 2020 Names......GNN, 1980 - 2020 Hydrography.....GNN, 1980 - 2020 Contours.....National Hydrography Dataset, 2003 - 2018 Contours.....National Elevation Dataset, 2016 Boundaries.....Multiple sources; see metadata file 2018 - 2019 Public Land Survey System......BLM, 2020 Wetlands......FWS National Wetlands Inventory Not Available



NSN. 7 6 4 3 0 1 6 3 6 5 3 6 1 NGA REF NO. US GS X 2 4 K 2 0 3 8 7

State Route