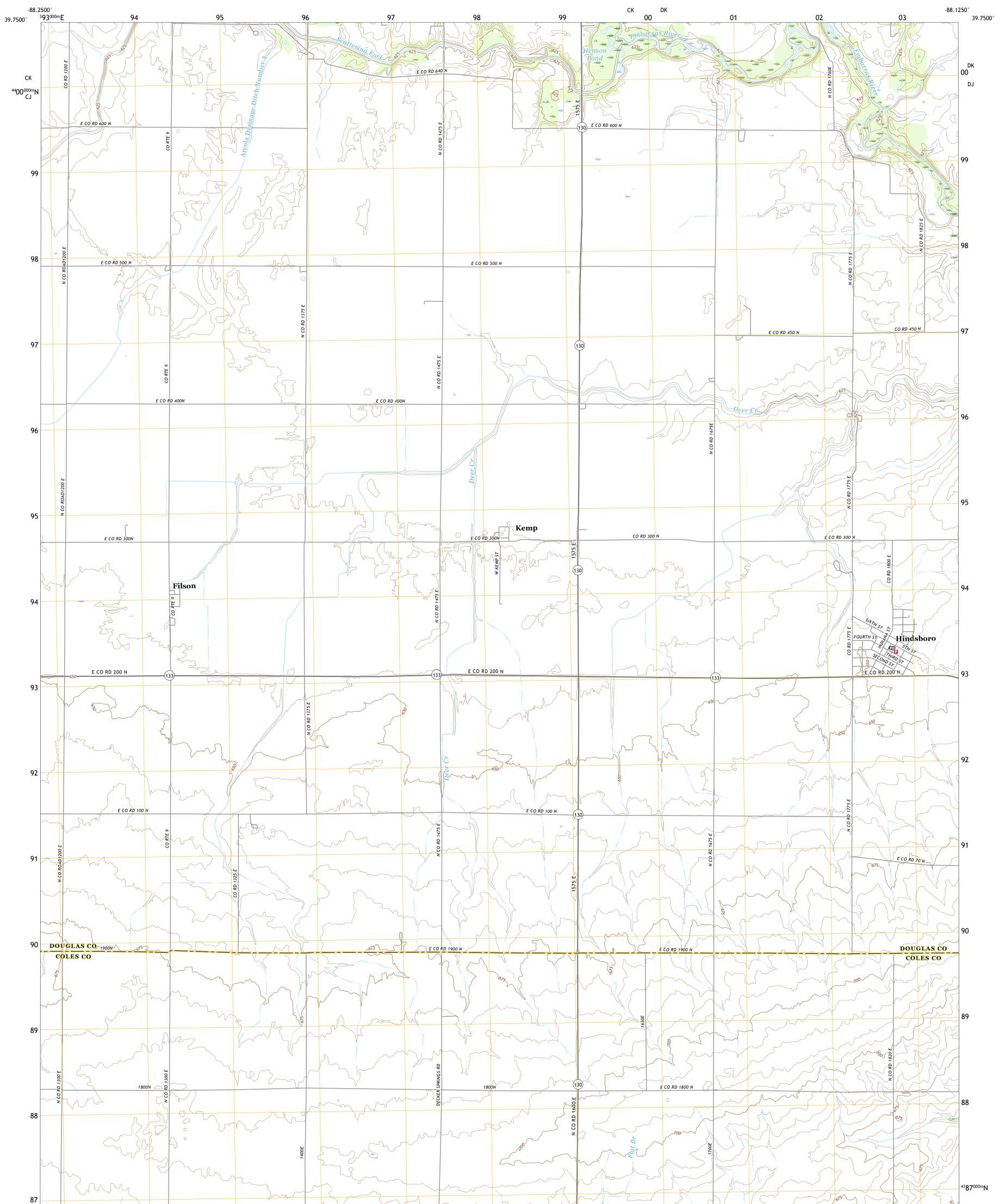
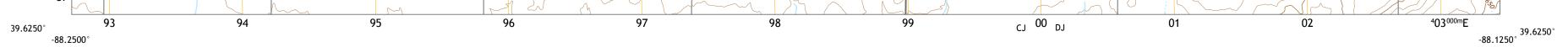


HINDSBORO QUADRANGLE ILLINOIS 7.5-MINUTE SERIES





Produced by the United States Geological Survey North American Datum of 1983 (NAD83) World Geodetic System of 1984 (WGS84). Projection and 1 000-meter grid:Universal Transverse Mercator, Zone 16S This map is not a legal document. Boundaries may be generalized for this map scale. Private lands within government reservations may not be shown. Obtain permission before entering private lands.

 Imagery......NAIP, August 2015 - October 2015

 Roads.....U.S.
 Bureau, 2017

 Names.....GNIS, 1980 - 2017

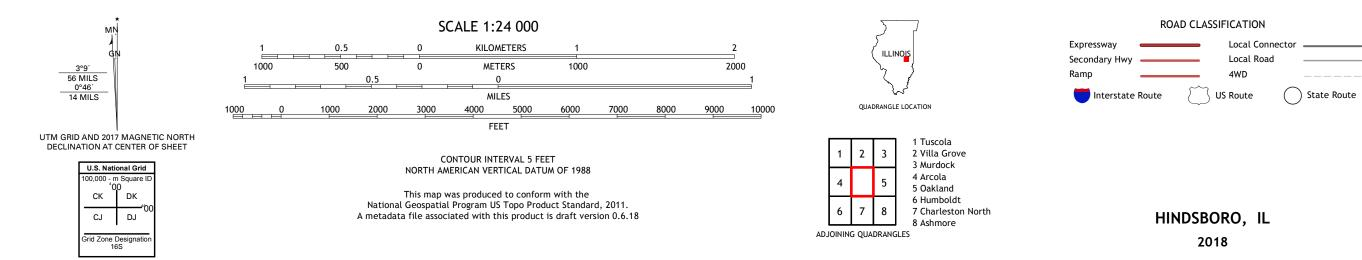
 Hydrography.....National Hydrography Dataset, 2006 - 2011

 Contours.....National Elevation Dataset, 2018

 Boundaries.....Multiple sources; see metadata file 2014 - 2016

 Public Land Survey System......BLM, 2017

 Wetlands.....FWS National Wetlands Inventory 1983



##