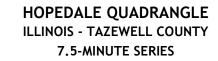
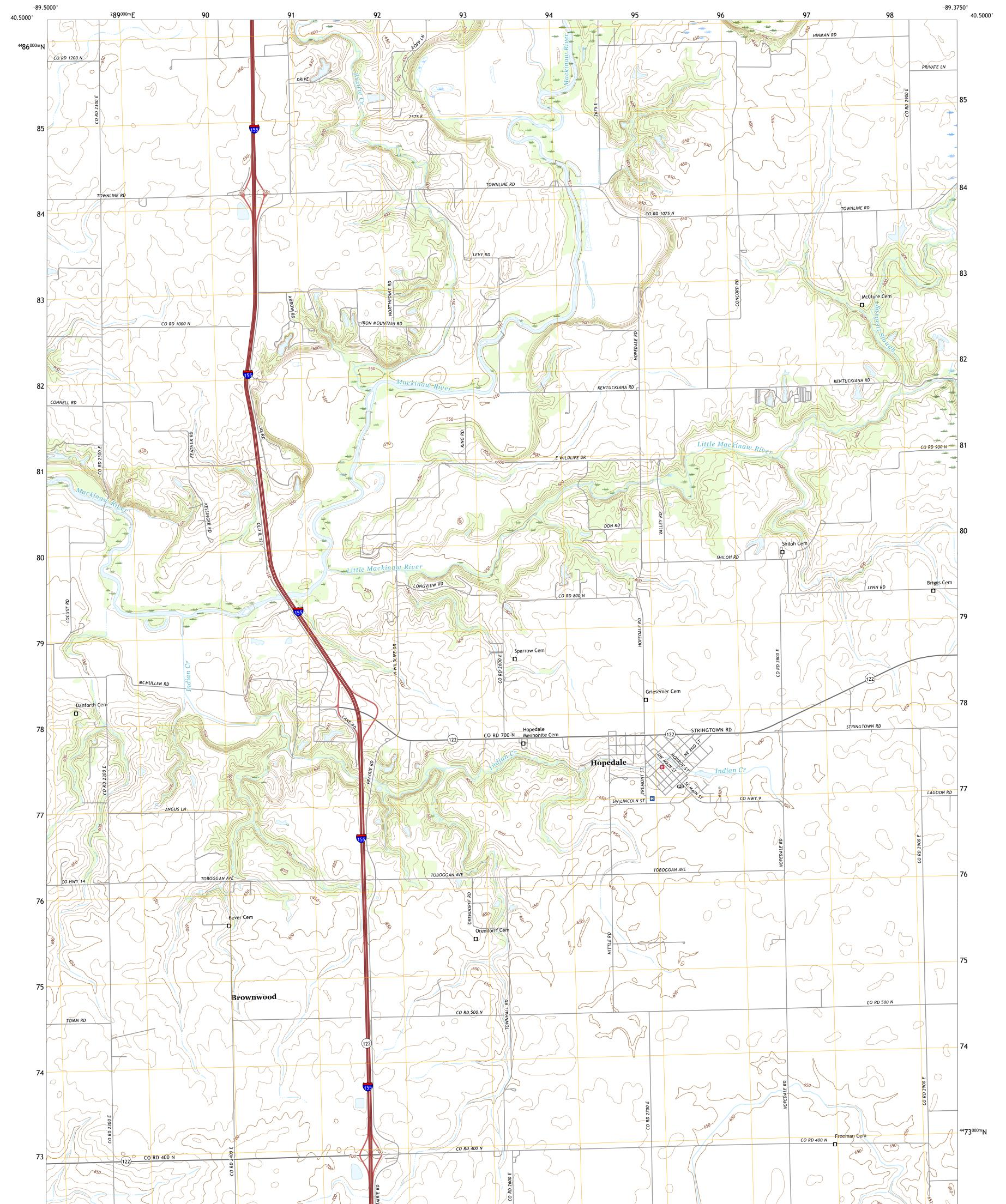
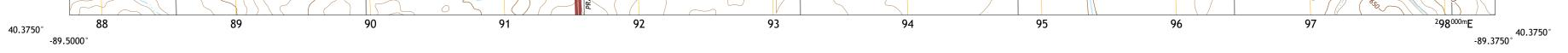


U.S. DEPARTMENT OF THE INTERIOR U.S. GEOLOGICAL SURVEY









Produced by the United States Geological Survey North American Datum of 1983 (NAD83) World Geodetic System of 1984 (WGS84). Projection and 1 000-meter grid:Universal Transverse Mercator, Zone 16T This map is not a legal document. Boundaries may be generalized for this map scale. Private lands within government reservations may not be shown. Obtain permission before entering private lands.

 Imagery......NAIP, August 2019 - August 2019

 Roads......NAIP, August 2019 - August 2019

 Roads......Naional U.S. Census Bureau, 2017

 Names......GNIS, 1980 - 2020

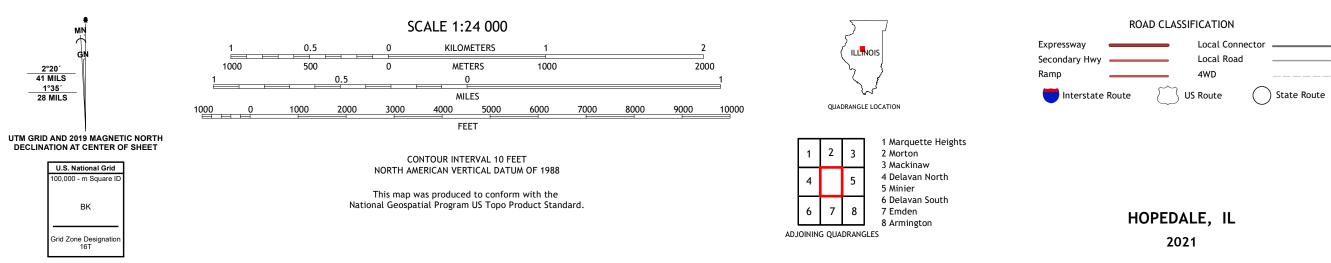
 Hydrography......Santonal Hydrography Dataset, 2006 - 2018

 Contours.....National Elevation Dataset, 2012

 Boundaries......Multiple sources; see metadata file 2018 - 2019

 Public Land Survey System.......BLM, 2020

 Wetlands......FWS National Wetlands Inventory Not Available



NSN. 7 6 4 3 0 1 6 3 6 5 3 7 2 NGA REF NO. US GSX 2 4 K 2 0 9 7 2
