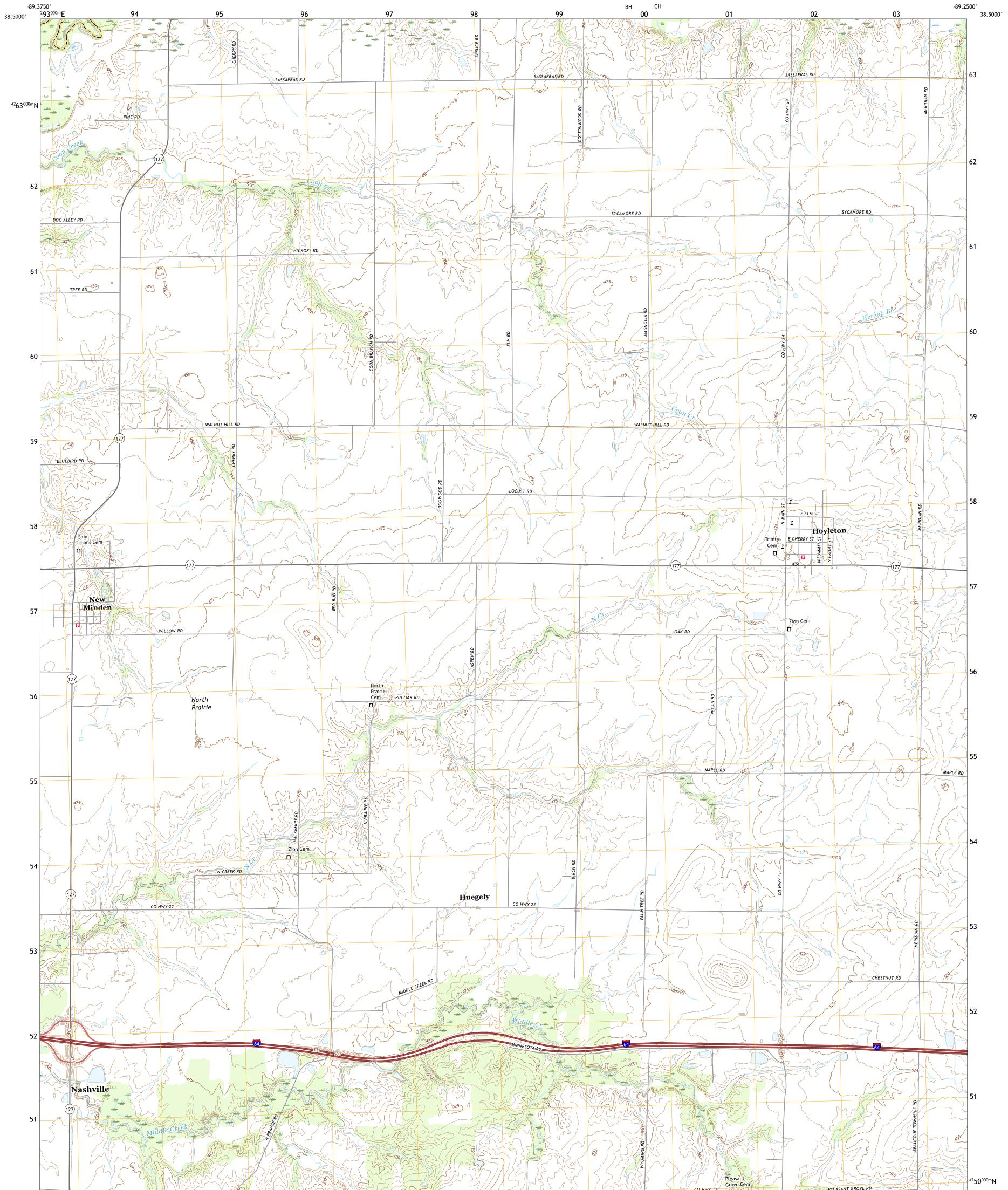
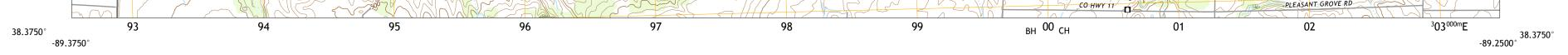


U.S. DEPARTMENT OF THE INTERIOR U.S. GEOLOGICAL SURVEY




HOYLETON QUADRANGLE ILLINOIS 7.5-MINUTE SERIES





Produced by the United States Geological Survey North American Datum of 1983 (NAD83) World Geodetic System of 1984 (WGS84). Projection and 1 000-meter grid:Universal Transverse Mercator, Zone 165 This map is not a legal document. Boundaries may be generalized for this map scale. Private lands within government reservations may not be shown. Obtain permission before entering private lands.

Imagery.... Roads..... Names.....NAIP, July 2015 - October 2015 U.S. Census Bureau, 2017GNIS, 1980 - 2017 Names......GNN, 1980 - 2017 Hydrography.....GNN, 1980 - 2016 Contours.....National Hydrography Dataset, 2006 - 2016 Boundaries.....Multiple sources; see metadata file 2014 - 2016 Public Land Survey System......BLM, 2017 Wetlands......FWS National Wetlands Inventory 1981 - 1982



NSN. 7 6 4 3 0 1 6 3 6 5 3 7 4 NGA REF NO. US GSX24 K 2 1 3 0 6

State Route