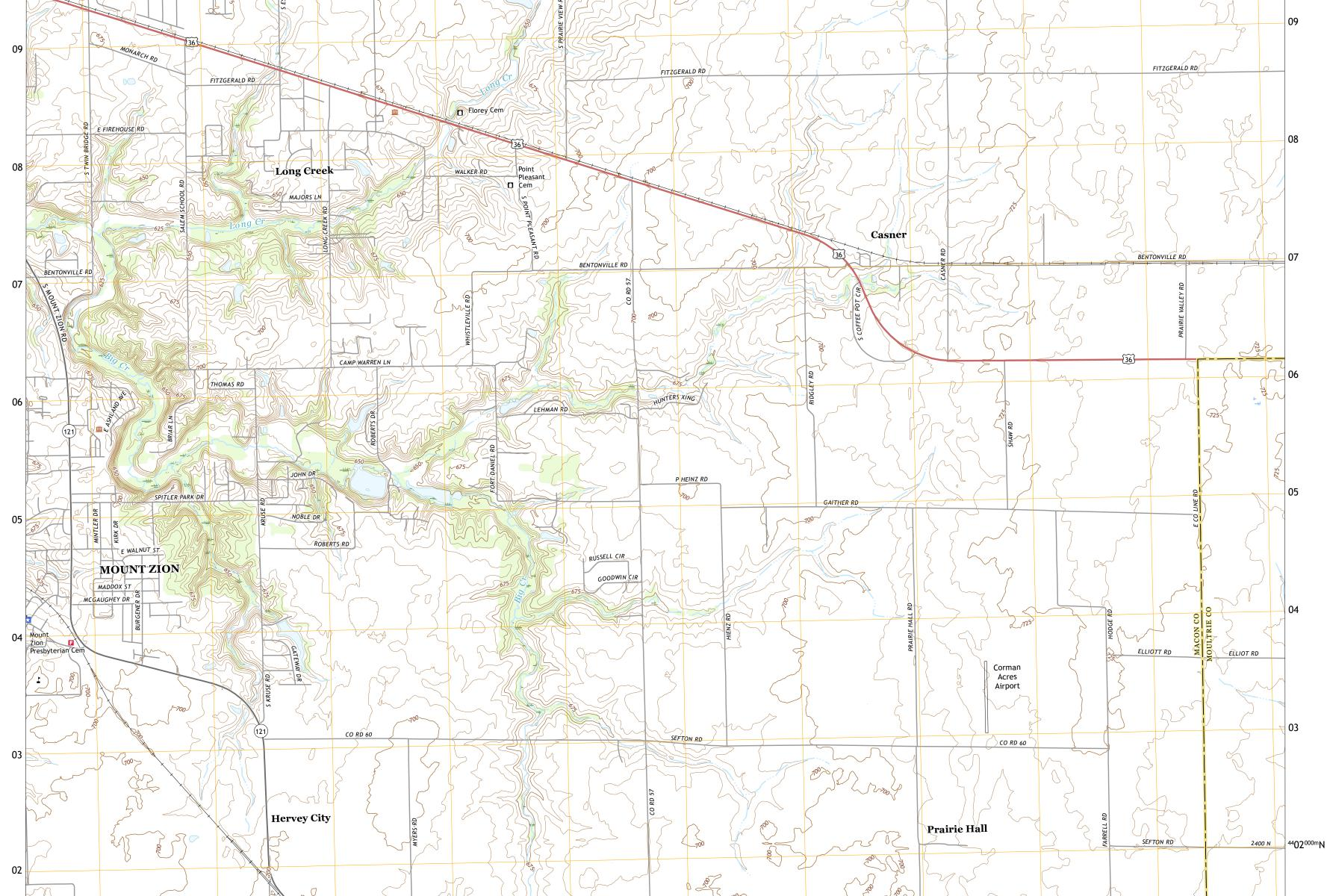



OCEAN TRL





Produced by the United States Geological Survey North American Datum of 1983 (NAD83) World Geodetic System of 1984 (WGS84). Projection and 1 000-meter grid:Universal Transverse Mercator, Zone 16S This map is not a legal document. Boundaries may be generalized for this map scale. Private lands within government reservations may not be shown. Obtain permission before entering private lands.

10



MŅ (

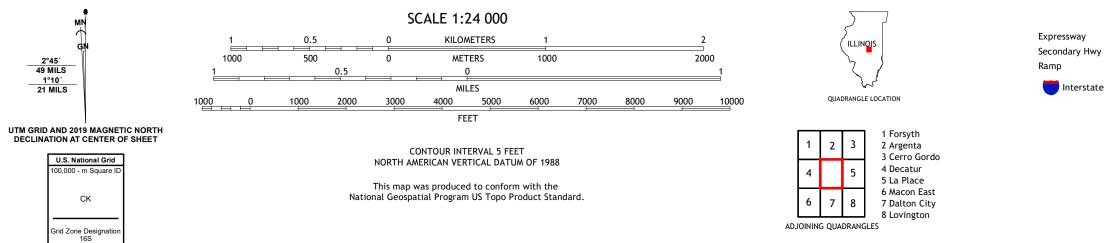
СК

Grid Zone Designation 16S

2°45′ 49 MILS

1°10′ 21 MILS

U.S. DEPARTMENT OF THE INTERIOR U.S. GEOLOGICAL SURVEY



ROAD CLASSIFICATION Local Connector Local Road Secondary Hwy 🗕 \_\_\_\_ 4WD US Route State Route lnterstate Route

LONG CREEK, IL

2021

LONG CREEK QUADRANGLE

ILLINOIS