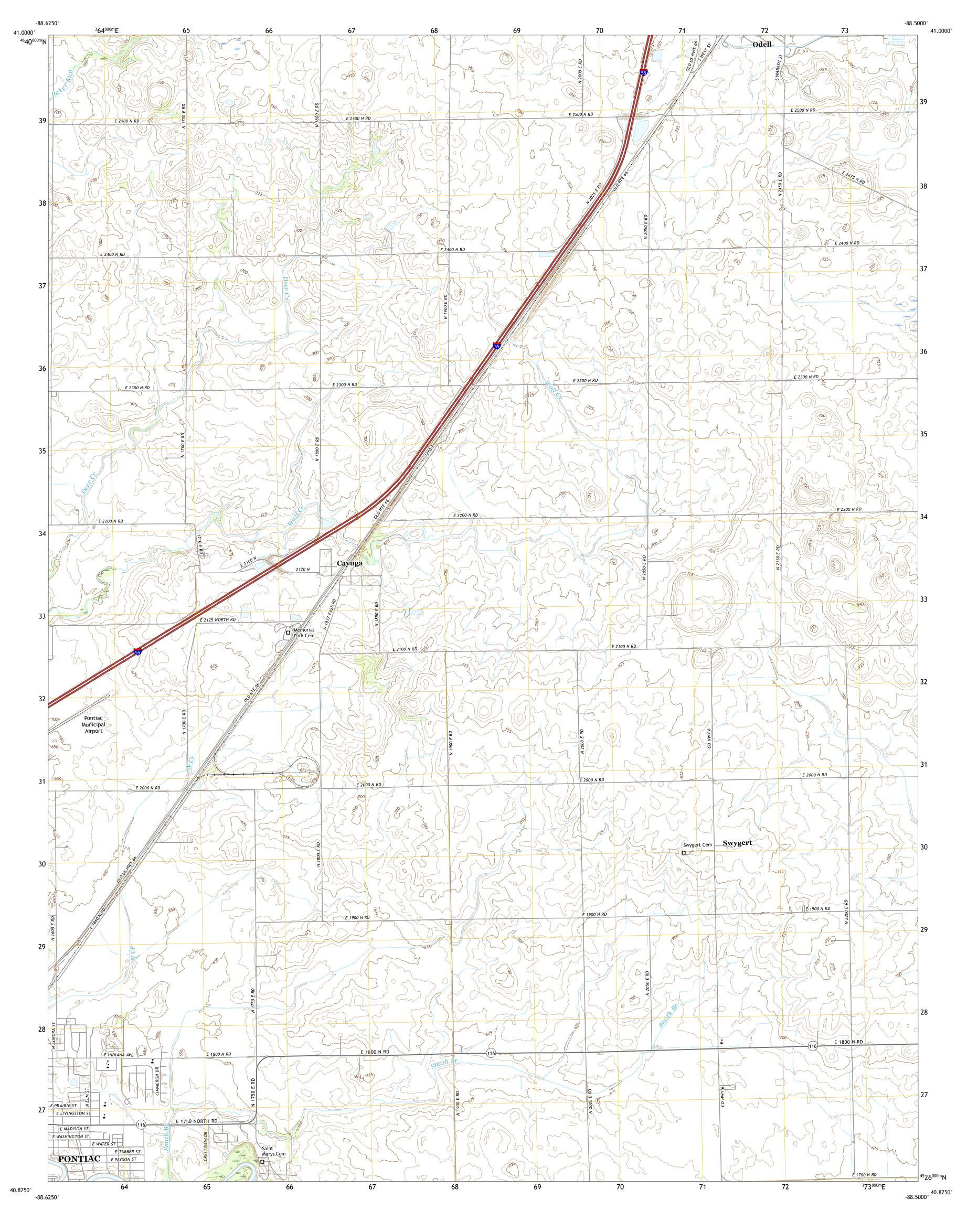
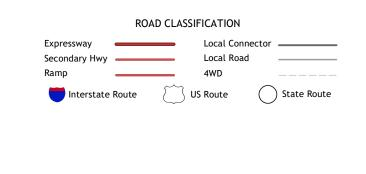



U.S. DEPARTMENT OF THE INTERIOR

U.S. GEOLOGICAL SURVEY





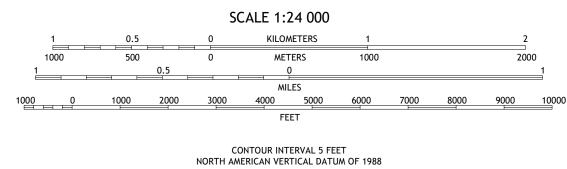
Produced by the United States Geological Survey



U.S. National Grid 100,000 - m Square ID

CL

Grid Zone Designation



This map was produced to conform with the National Geospatial Program US Topo Product Standard.

