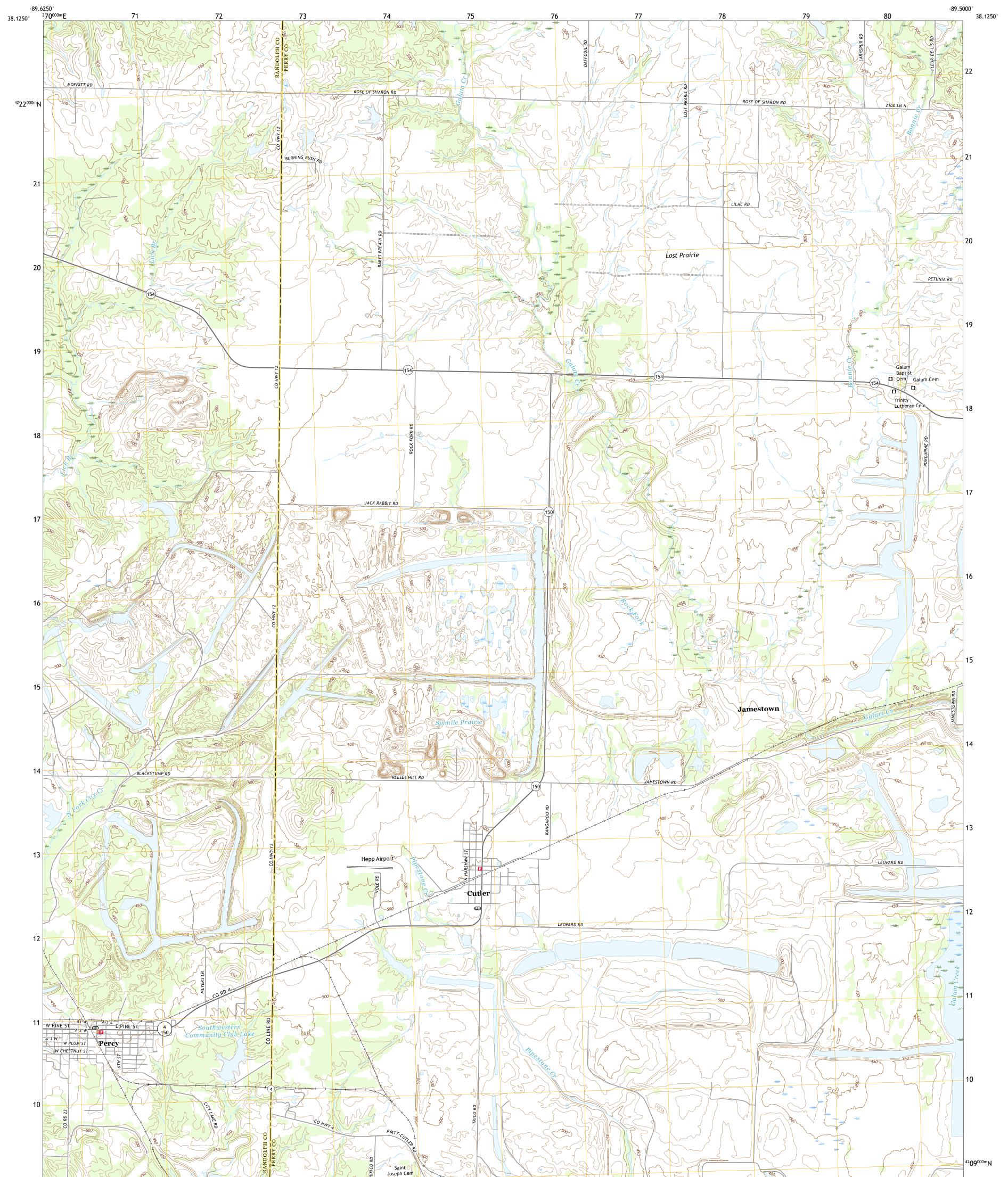
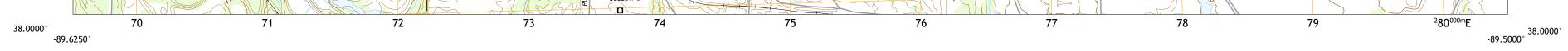


## U.S. DEPARTMENT OF THE INTERIOR U.S. GEOLOGICAL SURVEY



PERCY QUADRANGLE ILLINOIS 7.5-MINUTE SERIES





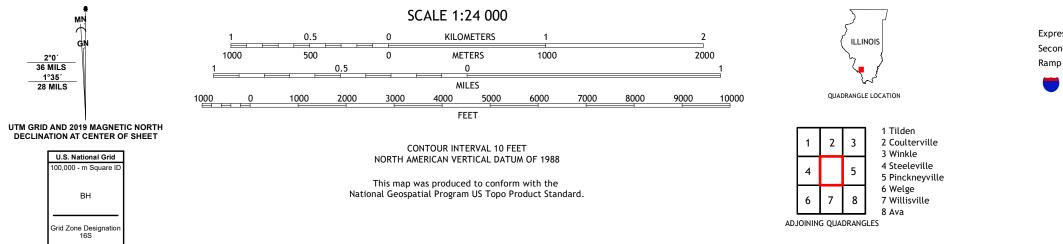
Produced by the United States Geological Survey North American Datum of 1983 (NAD83) World Geodetic System of 1984 (WGS84). Projection and 1 000-meter grid:Universal Transverse Mercator, Zone 165 This map is not a legal document. Boundaries may be generalized for this map scale. Private lands within government reservations may not be shown. Obtain permission before entering private lands.

MN (

BH

2°0′ 36 MILS

1°35′ 28 MILS



ROAD CLASSIFICATION Local Connector Expressway Local Road Secondary Hwy 🗕 \_\_\_\_\_ Ramp 4WD \_\_\_\_\_ US Route State Route Interstate Route

PERCY, IL

2021

