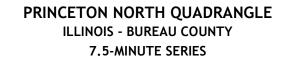
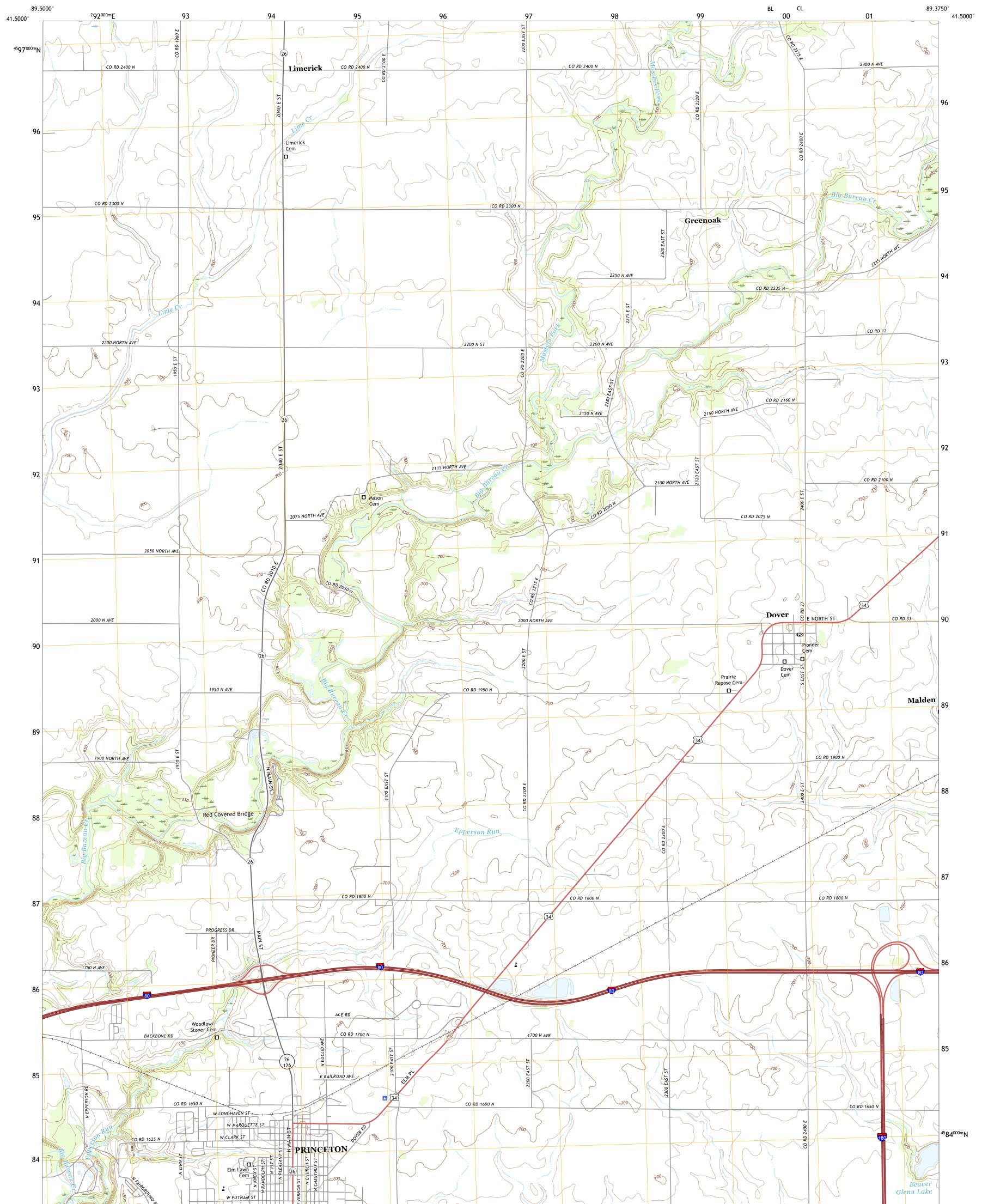



U.S. DEPARTMENT OF THE INTERIOR U.S. GEOLOGICAL SURVEY









Produced by the United States Geological Survey North American Datum of 1983 (NAD83) World Geodetic System of 1984 (WGS84). Projection and 1 000-meter grid:Universal Transverse Mercator, Zone 16T This map is not a legal document. Boundaries may be generalized for this map scale. Private lands within government reservations may not be shown. Obtain permission before entering private lands.

Imagery......NAIP, July 2015 - October 2015Roads......U.S. CensusBureau, 2017Names.....GNIS, 1980 - 2017Hydrography.....National Hydrography Dataset, 2006 - 2017Contours.....National Elevation Dataset, 2002 - 2008Boundaries.....Multiple sources; see metadata file 2014 - 2016Public Land Survey System......BLM, 2017Wetlands.....FWS National Wetlands Inventory 1984

