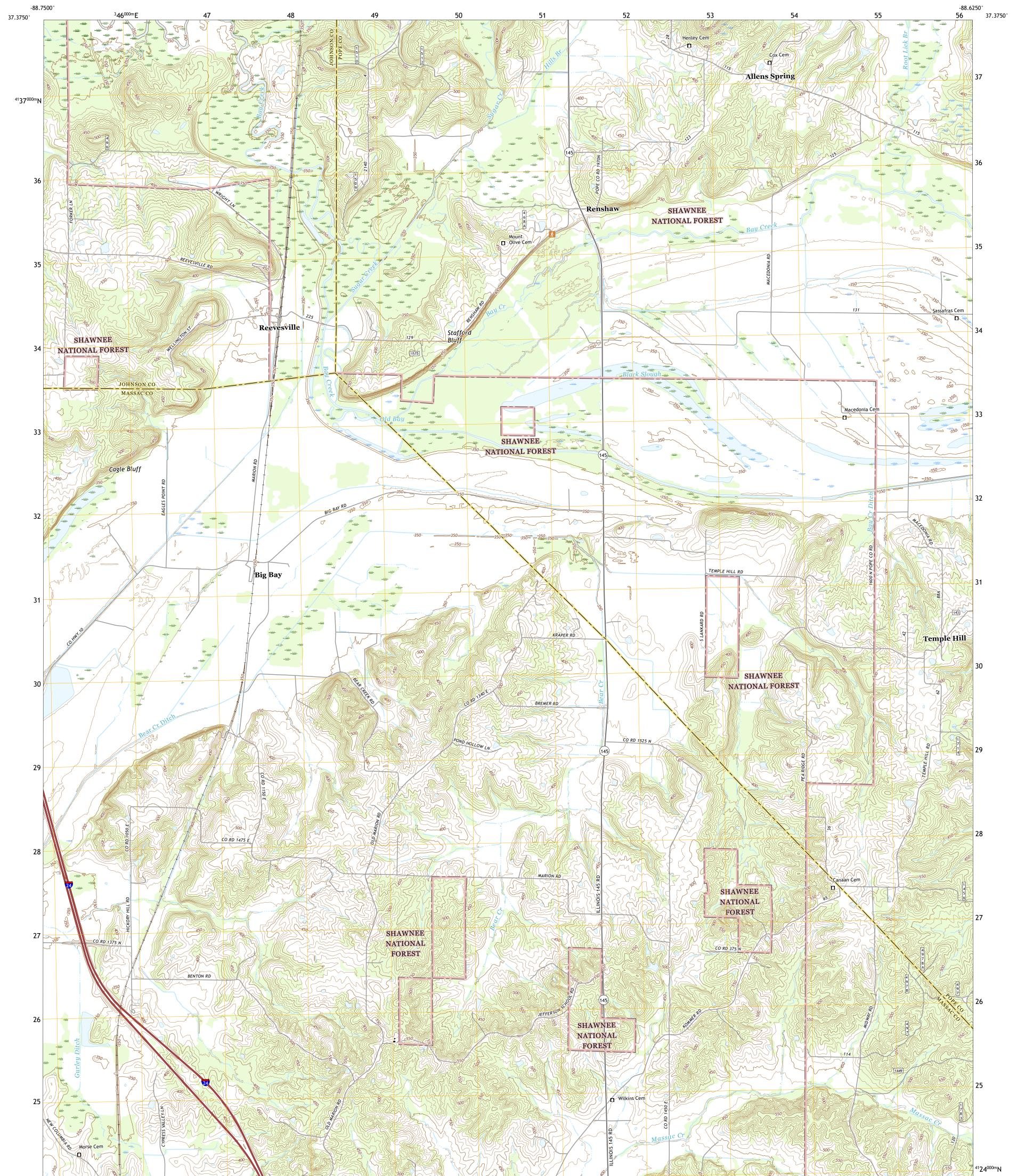


## U.S. DEPARTMENT OF THE INTERIOR U.S. GEOLOGICAL SURVEY



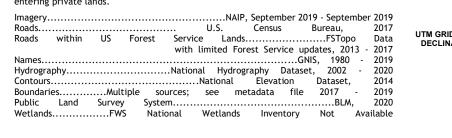
USEST SEPARCE USEST SEPARCE

REEVESVILLE QUADRANGLE ILLINOIS 7.5-MINUTE SERIES





Produced by the United States Geological Survey North American Datum of 1983 (NAD83) World Geodetic System of 1984 (WGS84). Projection and 1 000-meter grid:Universal Transverse Mercator, Zone 165 This map is not a legal document. Boundaries may be generalized for this map scale. Private lands within government reservations may not be shown. Obtain permission before entering private lands.

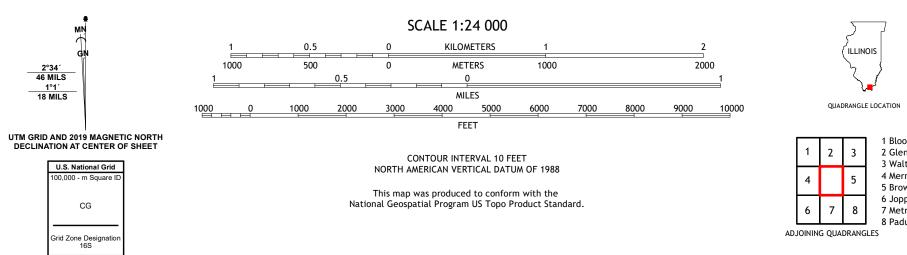


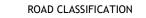
MŅ (

CG

2°34′ 46 MILS

1°1′ 18 MILS







Check with local Forest Service unit for current travel conditions and restrictions.



1 Bloomfield

3 Waltersburg

2 Glendale

4 Mermet 5 Brownfield

6 Joppa 7 Metropolis

8 Paducah NE

2021