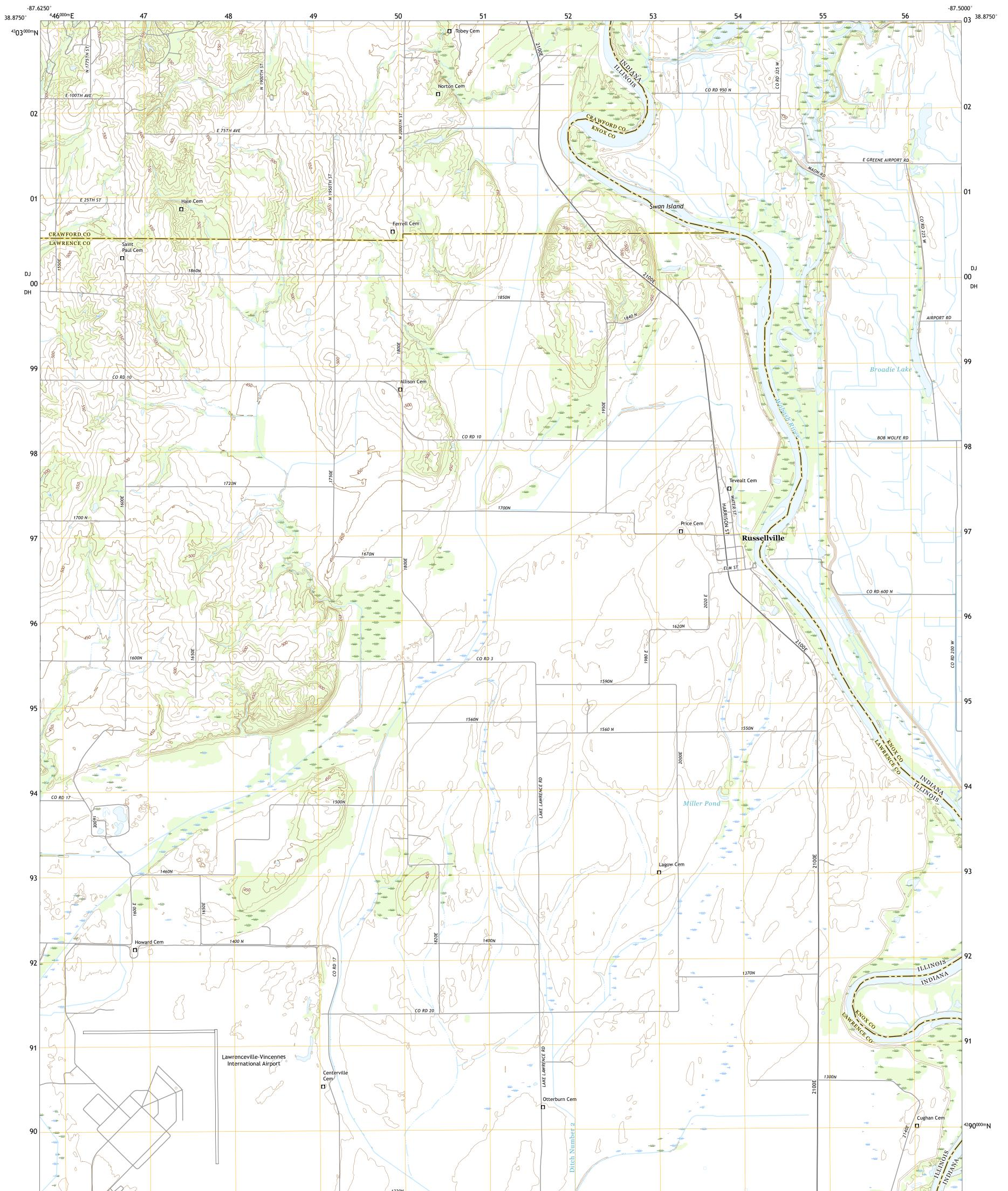
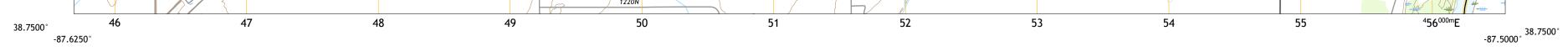
Science for a changing world

## U.S. DEPARTMENT OF THE INTERIOR U.S. GEOLOGICAL SURVEY



RUSSELLVILLE QUADRANGLE ILLINOIS - INDIANA 7.5-MINUTE SERIES





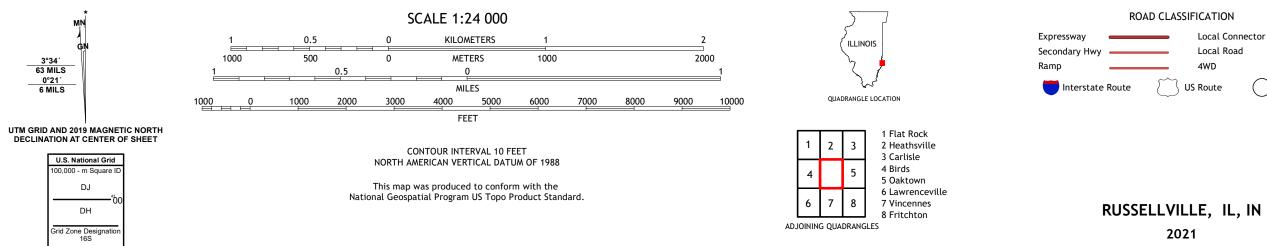
Produced by the United States Geological Survey North American Datum of 1983 (NAD83) World Geodetic System of 1984 (WGS84). Projection and 1 000-meter grid:Universal Transverse Mercator, Zone 16S This map is not a legal document. Boundaries may be generalized for this map scale. Private lands within government reservations may not be shown. Obtain permission before entering private lands.


Imagery......NAIP, August 2019 - June 2020 Roads......U.S. Census Bureau, 2016 - 2019 Names......GNIS, 1979 - 2020 Hydrography.....National Hydrography Dataset, 2006 - 2019 Contours.....National Elevation Dataset, 2017 Boundaries......Multiple sources; see metadata file 2018 - 2020 Public Land Survey System......BLM, 2018 - 2020 Wotlande Wetlands.....FWS National Wetlands Inventory 1980

MŅ

3°34′ 63 MILS

0°21′ 6 MILS





2021

