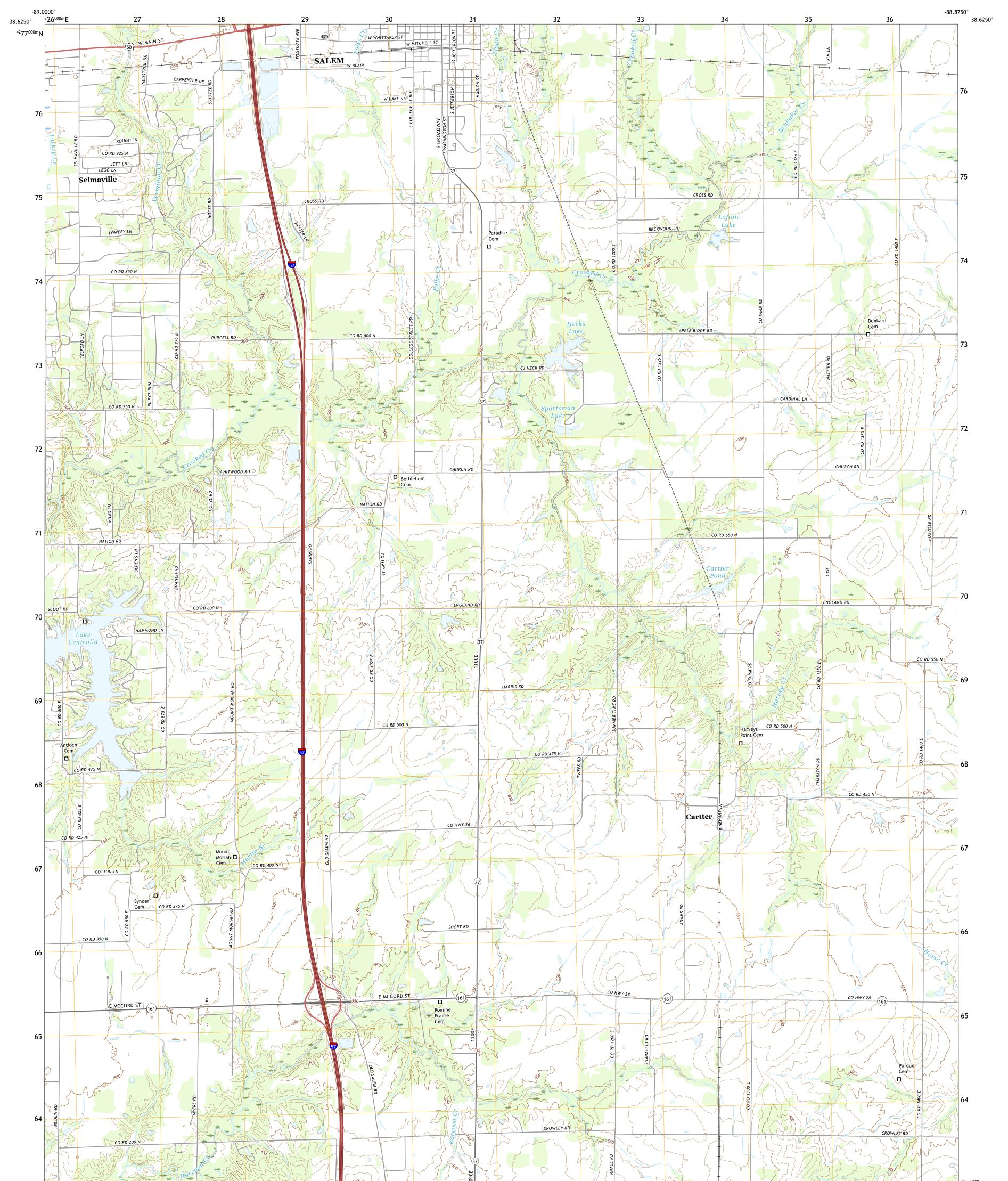
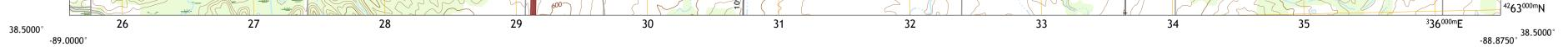


U.S. DEPARTMENT OF THE INTERIOR U.S. GEOLOGICAL SURVEY



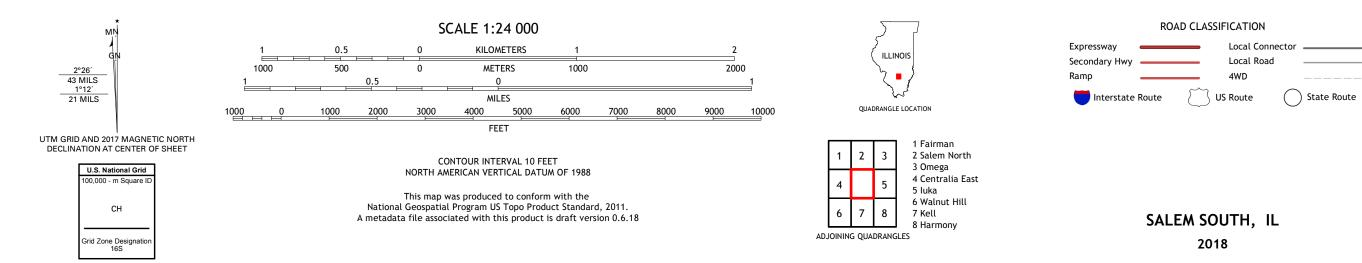
SALEM SOUTH QUADRANGLE ILLINOIS - MARION COUNTY 7.5-MINUTE SERIES





Produced by the United States Geological Survey North American Datum of 1983 (NAD83) World Geodetic System of 1984 (WGS84). Projection and 1 000-meter grid:Universal Transverse Mercator, Zone 16S This map is not a legal document. Boundaries may be generalized for this map scale. Private lands within government reservations may not be shown. Obtain permission before entering private lands.

Imagery......NAIP, July 2015 - October 2015Roads......U.S.CensusNames......GNIS, 1980 - 2016Hydrography.....National Hydrography Dataset, 2006 - 2011Contours.....National Elevation Dataset, 2016Boundaries.....Multiple sources; see metadata file 2014 - 2016Public Land Survey System.....BLM, 2017Wetlands.....FWS National Wetlands Inventory 1982 - 1983



NSN. 7 6 4 3 0 1 6 3 6 5 7 5 4 NGA REF NO. US GSX24 K 394 4 1