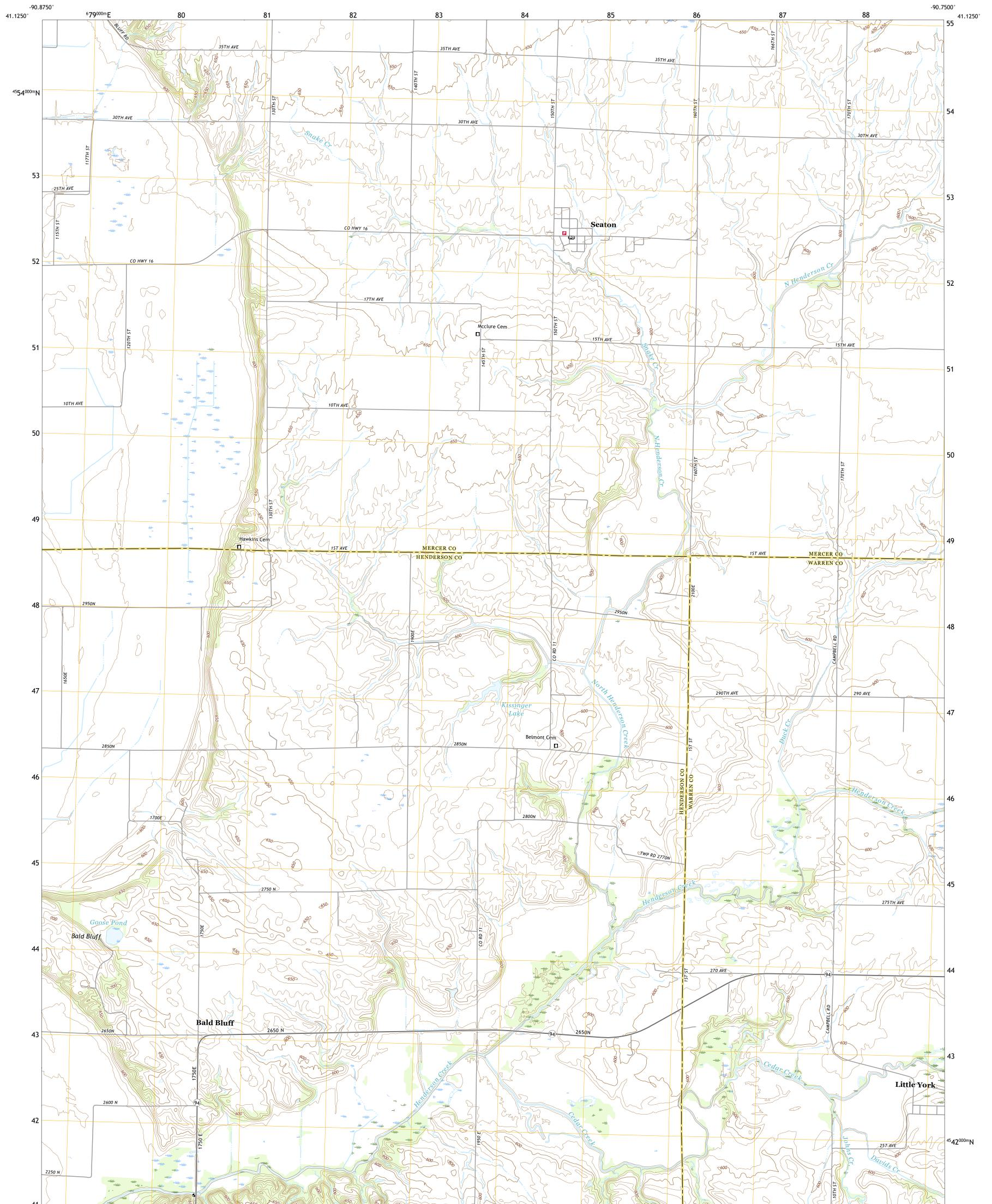
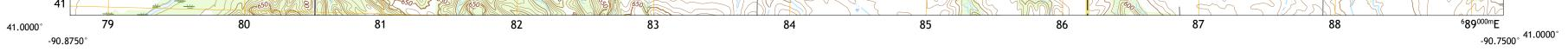


U.S. DEPARTMENT OF THE INTERIOR U.S. GEOLOGICAL SURVEY



SEATON QUADRANGLE ILLINOIS 7.5-MINUTE SERIES





Produced by the United States Geological Survey North American Datum of 1983 (NAD83) World Geodetic System of 1984 (WGS84). Projection and 1 000-meter grid:Universal Transverse Mercator, Zone 15T This map is not a legal document. Boundaries may be generalized for this map scale. Private lands within government reservations may not be shown. Obtain permission before entering private lands.

 Imagery......NAIP, July 2019 - August 2019

 Roads......NAIP, July 2019 - August 2019

 Roads......Naional Bureau, 2017

 Names......GNIS, 1980 - 2020

 Hydrography......GNIS, 1980 - 2020

 Hydrography......National Hydrography Dataset, 2006 - 2018

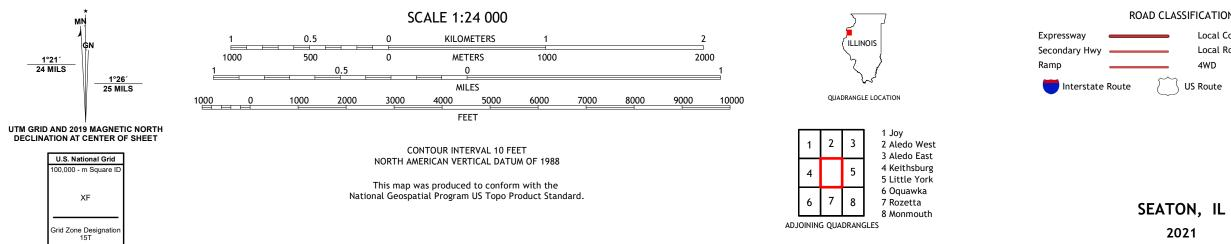
 Contours......National Elevation Dataset, 2016

 Boundaries.....Multiple sources; see metadata file 2018 - 2019

 Public Land Survey System.......BLM, 2020

 Wetlands......FWS National Wetlands Inventory Not Available

1°21´ 24 MILS



ROAD CLASSIFICATION Local Connector Local Road _____ ____ 4WD _____ US Route State Route Interstate Route

2021

