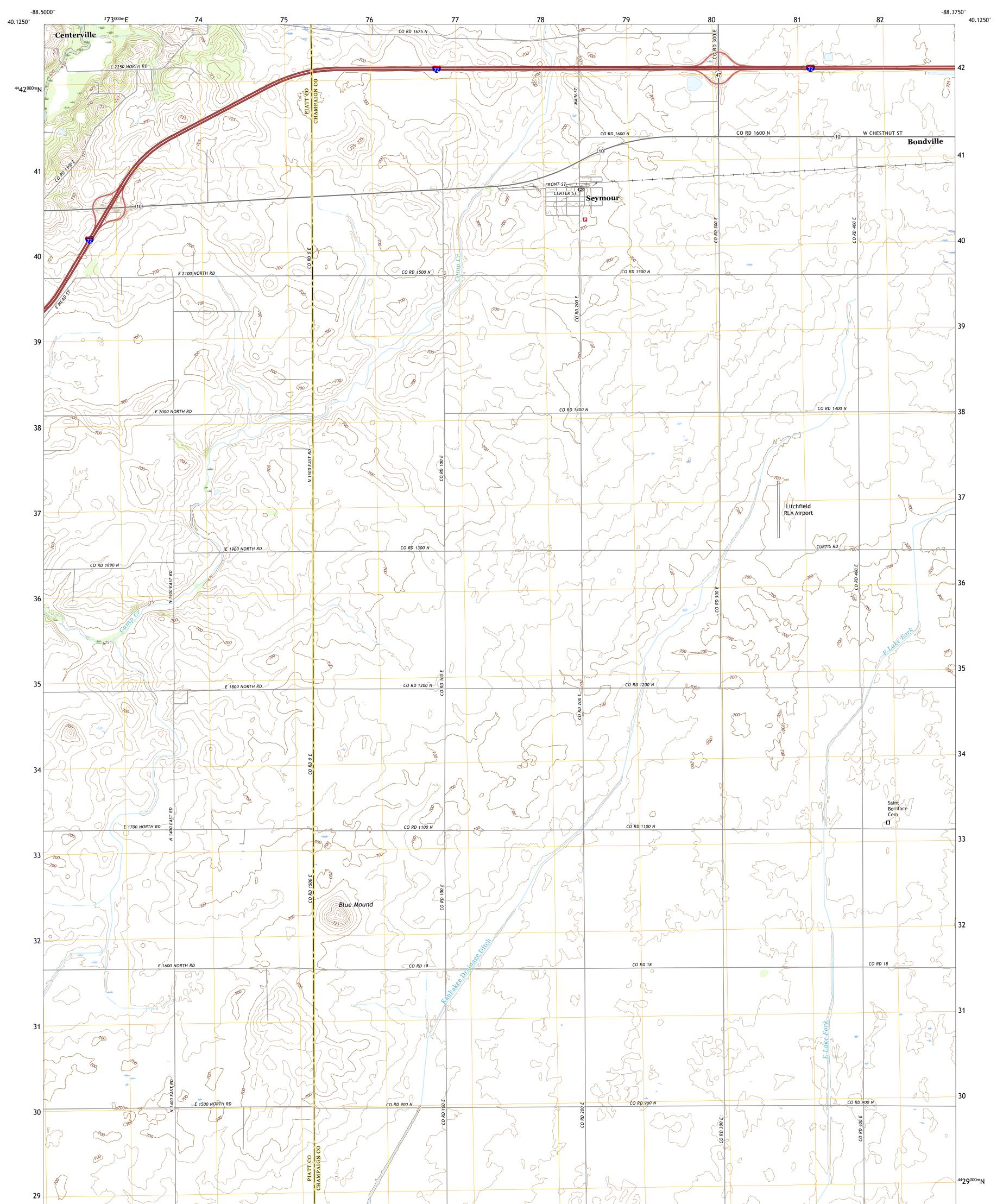


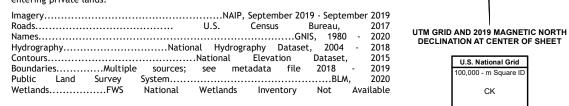
## The National Map US Topo







Produced by the United States Geological Survey North American Datum of 1983 (NAD83) World Geodetic System of 1984 (WGS84). Projection and 1 000-meter grid:Universal Transverse Mercator, Zone 16T\16S This map is not a legal document. Boundaries may be generalized for this map scale. Private lands within government reservations may not be shown. Obtain permission before entering private lands.



MN T

U.S. National Grid 100,000 - m Square ID

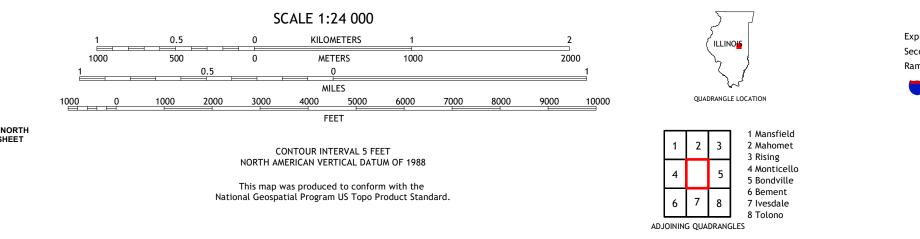
CK

Grid Zone Designat

16T 16S 40°N

3°4′ 55 MILS

0°56′ 17 MILS





SEYMOUR, IL

2021