


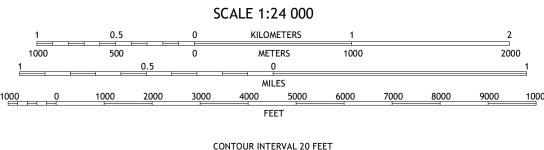
Produced by the United States Geological Survey

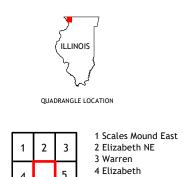
entering private lands.



YG BM

90°W





5 Kent

8 Loran

ADJOINING QUADRANGLES

6 Blackhawk 7 Pleasant Valley

