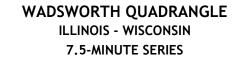
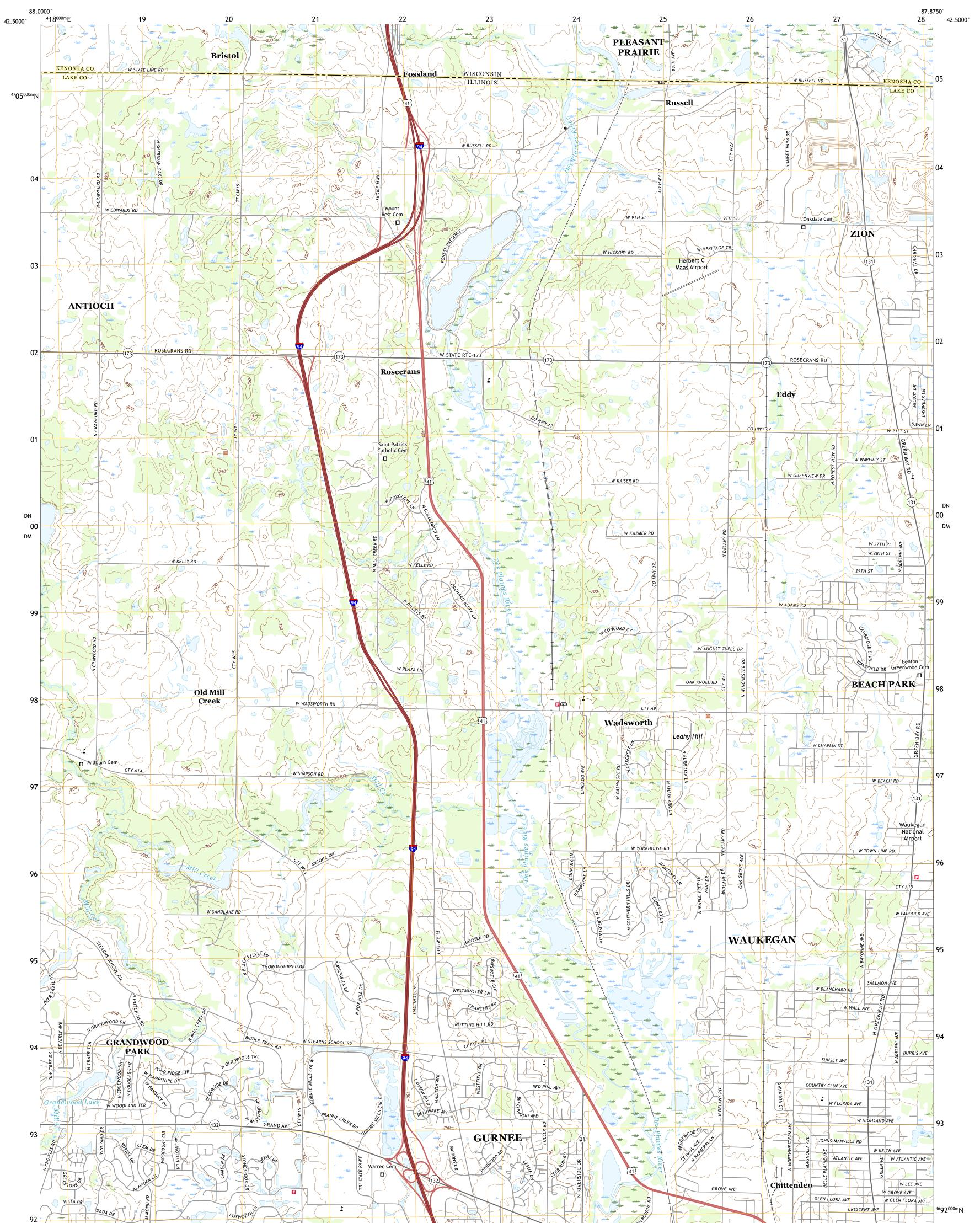


Science for a changing world

U.S. DEPARTMENT OF THE INTERIOR

U.S. GEOLOGICAL SURVEY

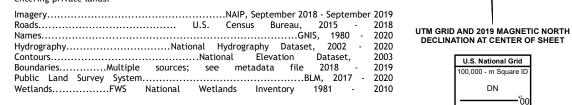




The National Map US Topo



Produced by the United States Geological Survey North American Datum of 1983 (NAD83) World Geodetic System of 1984 (WGS84). Projection and 1 000-meter grid: Universal Transverse Mercator, Zone 16T This map is not a legal document. Boundaries may be generalized for this map scale. Private lands within government reservations may not be shown. Obtain permission before entering private lands.



MN

U.S. National Grid

0,000 - m Squar

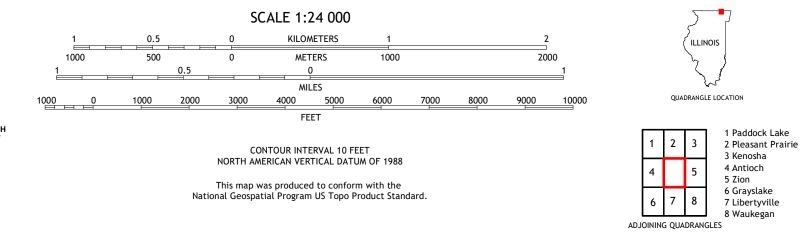
DN

DM

Grid Zone Designati 16T

3°46′ 67 MILS

0°38′ 11 MILS





2021



NSN. 7 6 4 3 0 1 6 3 6 5 8 7 2 NGA REF NO. US GS X 2 4 K 4 7 1 1 3