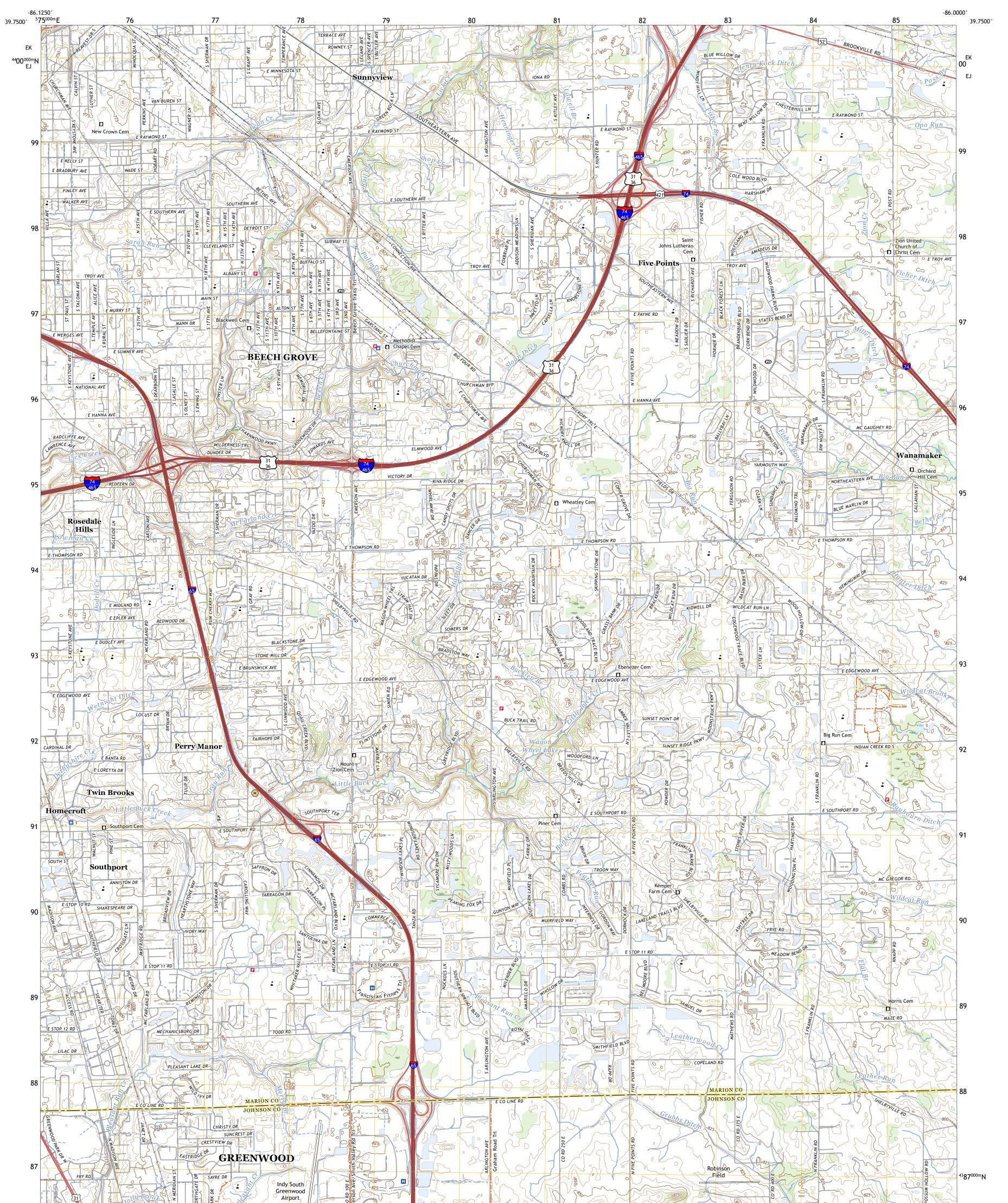


U.S. DEPARTMENT OF THE INTERIOR U.S. GEOLOGICAL SURVEY



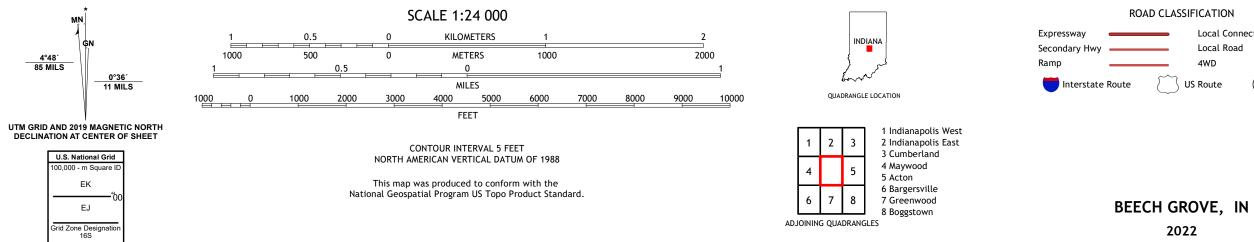
BEECH GROVE QUADRANGLE INDIANA 7.5-MINUTE SERIES

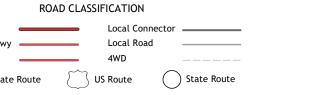




Produced by the United States Geological Survey North American Datum of 1983 (NAD83) World Geodetic System of 1984 (WGS84). Projection and 1 000-meter grid: Universal Transverse Mercator, Zone 16S This map is not a legal document. Boundaries may be generalized for this map scale. Private lands within government reservations may not be shown. Obtain permission before entering private lands.

......NAIP, June 2020 - June 2020U.S. Census Bureau, 2016 - 2019GNIS, 1979 - 2022 Imagery..... Roads..... Names..... Public Land Survey System..... Wetlands......FWS Natio Wetlands National Inventory 1980





2022

