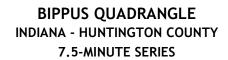
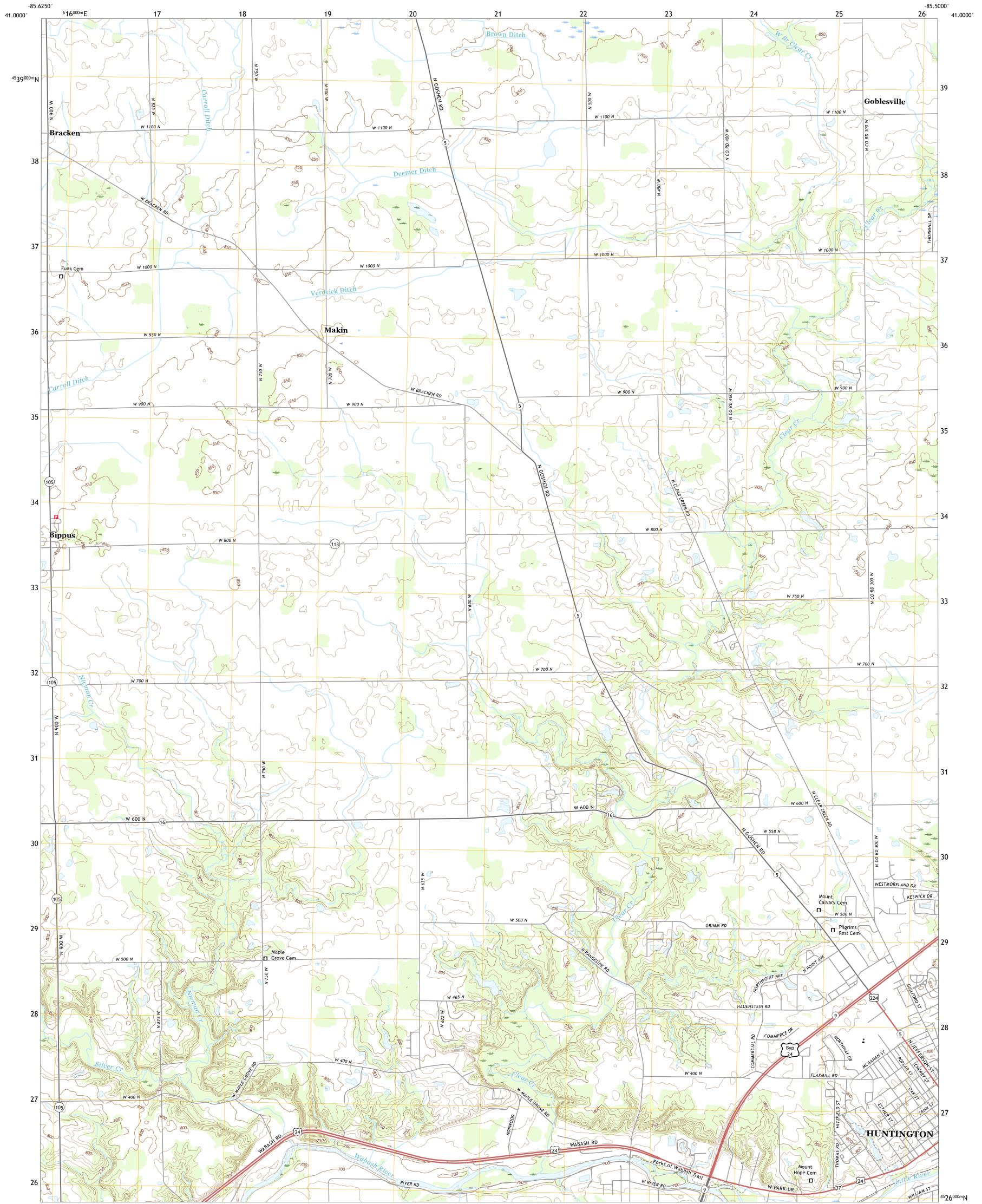


U.S. DEPARTMENT OF THE INTERIOR U.S. GEOLOGICAL SURVEY









Produced by the United States Geological Survey North American Datum of 1983 (NAD83) World Geodetic System of 1984 (WGS84). Projection and 1 000-meter grid:Universal Transverse Mercator, Zone 16T This map is not a legal document. Boundaries may be generalized for this map scale. Private lands within government reservations may not be shown. Obtain permission before entering private lands.

Imagery..... Roads...... Names.....NAIP, June 2016 - October 2016U.S. Census Bureau, 2016 - 2019GNIS, 1979 - 2018

 Names......GNN, 1979 - 2018

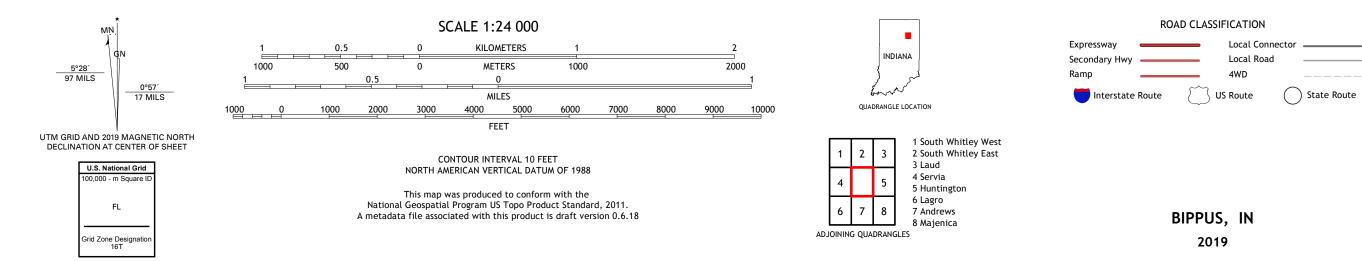
 Hydrography.....National Hydrography Dataset, 2002 - 2019

 Contours.....National Elevation Dataset, 2016

 Boundaries.....Multiple sources; see metadata file 2017 - 2018

 Public Land Survey System......BLM, 2018

 Wetlands......FWS National Wetlands Inventory 1980



NSN. 7643016365991 NGA REF NO. US GS X 24 K 3957
