


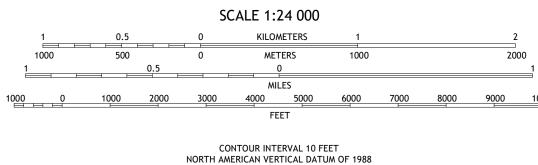
National

Wetlands



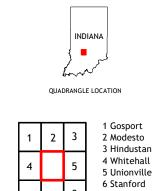
EJ

Grid Zone Designati 16S



This map was produced to conform with the

National Geospatial Program US Topo Product Standard.



ADJOINING QUADRANGLES

7 Clear Creek

8 Allens Creek

