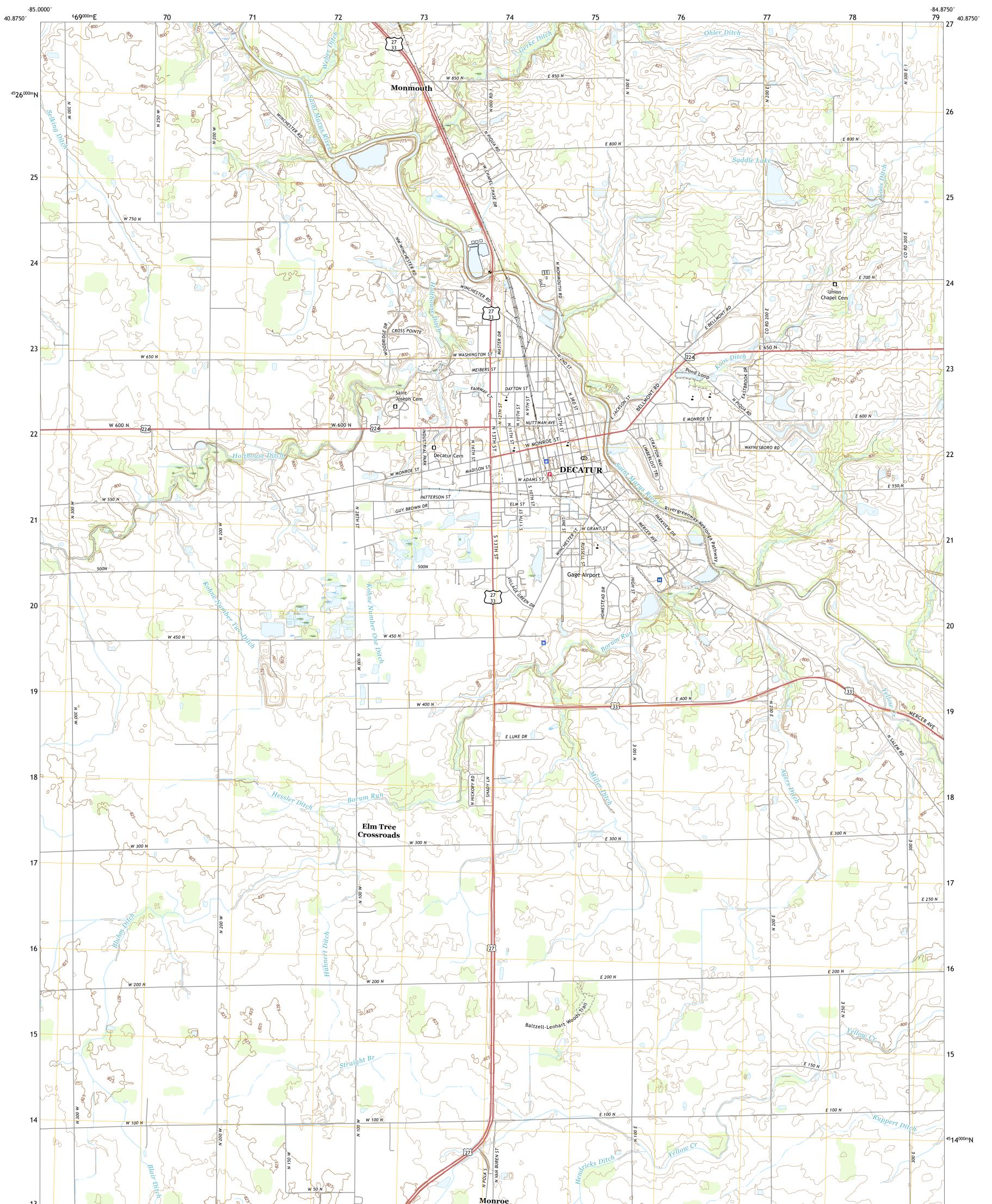



U.S. DEPARTMENT OF THE INTERIOR U.S. GEOLOGICAL SURVEY



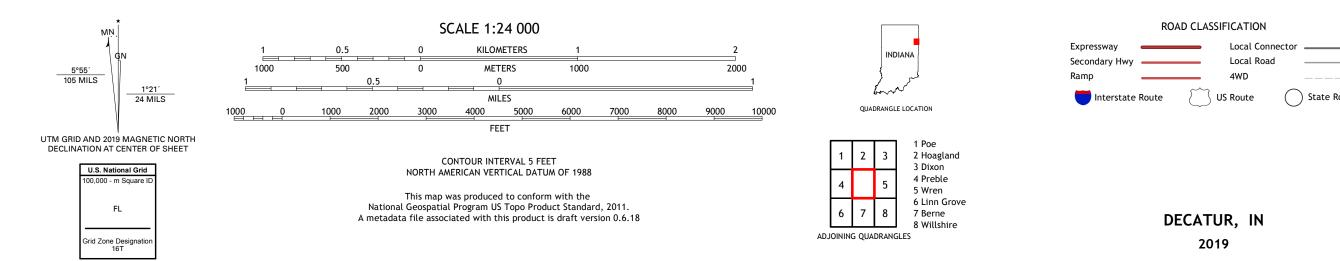
DECATUR QUADRANGLE INDIANA - ADAMS COUNTY 7.5-MINUTE SERIES





Produced by the United States Geological Survey North American Datum of 1983 (NAD83) World Geodetic System of 1984 (WGS84). Projection and 1 000-meter grid:Universal Transverse Mercator, Zone 16T This map is not a legal document. Boundaries may be generalized for this map scale. Private lands within government reservations may not be shown. Obtain permission before entering private lands.

Imagery.... Roads..... Names.....NAIP, June 2016 - October 2016 U.S. Census Bureau, 2016 - 2019GNIS, 1979 - 2019 GNIS, 1979 - 2019 Hydrography......National Hydrography Dataset, 2014 Contours......Multiple sources; see metadata file 2017 - 2018 Public Land Survey System......BLM, 2018 Wetlands......BLM, 2018



NSN. 76430163824K11659

State Route